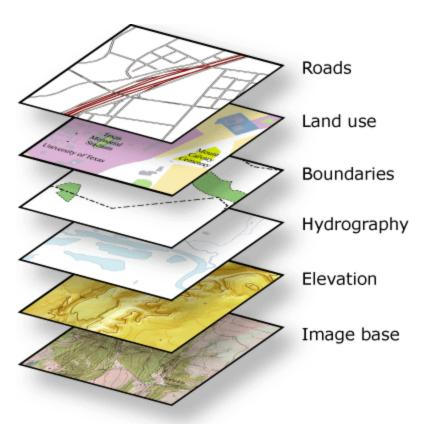


Presenter: Meizyanne Hicks

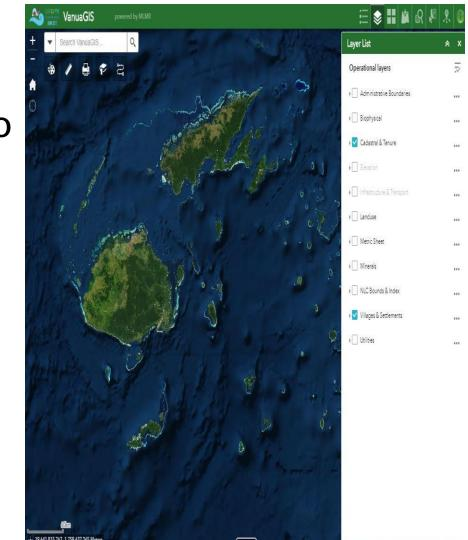
<u>Outline</u>

- Present Situation
- Looking to the Future
- Considerations



Present Situation

- Geospatial data is tied to the Earth's surface.
- Fiji's Geospatial information captured based on WGS72



Present Situation

- Geospatial information data sets:
 - Survey information
 - Topographic information
 - GPS data
 - Other
- National Geospatial Information Strategy (FGIMC)

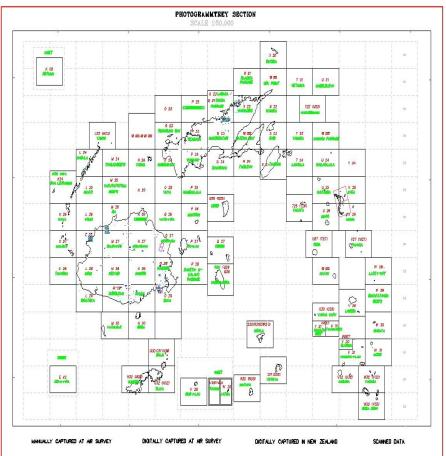


Fiji Geospatial Information Management Strategy

Output of the Fiji Geospatial Information Management Council

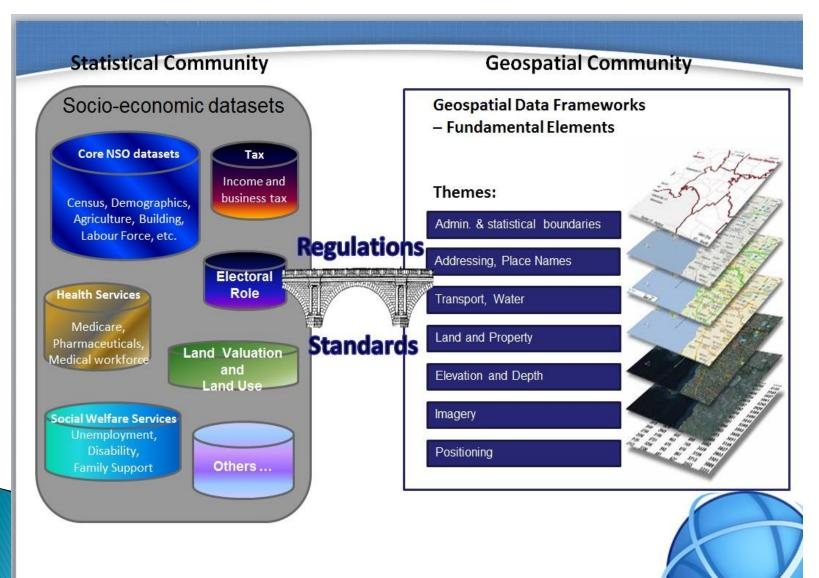
Looking to the Future

- Need to update Fiji's national maps (1:10000 maps)
- Origin of coordinates for Fiji's topographic sheet index and surveys



Connecting Fiji's Geospatial Information to Datum via GNSS CORS Considerations

- National coordination of geospatial information across the country to actively collaborate to coordinate the collection, management and use of geospatial information
- Interoperability
 - Access, combine and integrate different geospatial datasets.



- >Address safety and security issues
- Protect assets and lives
- Improved data consistency
- ➢Better understanding of data
- Improved documentation of information

resources

- >Improved data security and control
- >Promote informed planning and decision making

Thank You