

FIG Commission 7 Annual Meeting 25 – 27 October 2022 Seville Spain













26th October 2022

FIG C7 Annual Meeting | Seville Spain

Rohan Bennett | Incoming Chair 2023-26



FIG Commission 7 After Pandemic After Paez







1

Building the global community

2

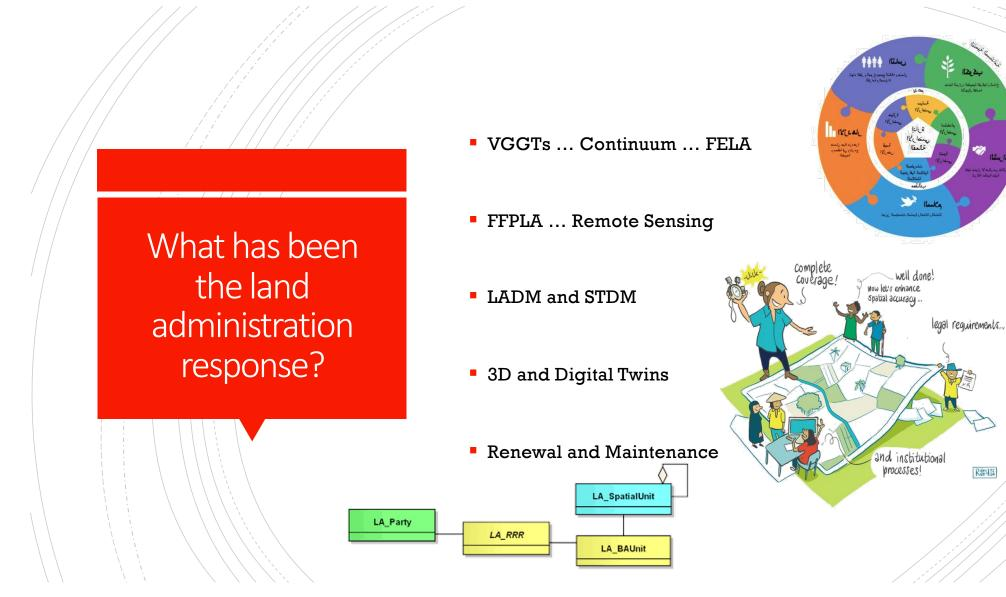
Sharing lessons between countries 3

Creating knowledge together 4

Advocating up and down

- Global conflicts and unrest
- Resource scarcity and economic impacts
- Digital transformation ...and disruption ... and cyber attacks
- SDGs and the 'cadastral divide'
- Skills and labour shortage equal representation

What is influencing right now?





- What needs to be the focus of FIG C7 right now?
- Should FIG C7 play to its strengths, or brand into new domains, or both?
- Where can FIG C& have the biggest impact, both globally, but, also nationally, and locally?

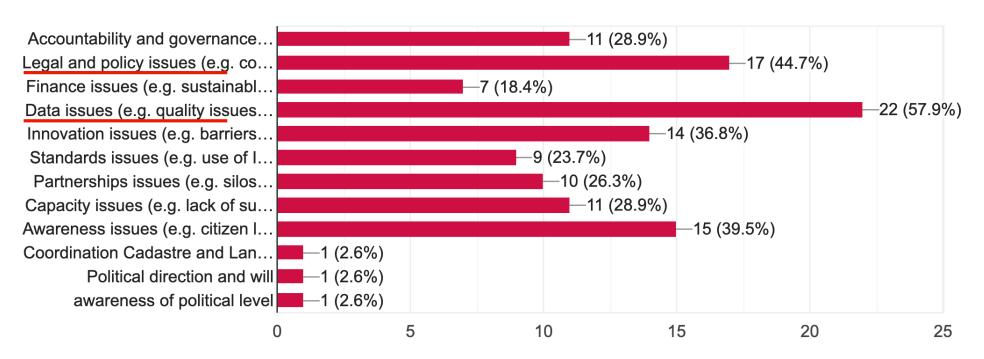
What do you think?

What are your challenges?

Where would you like us to focus?

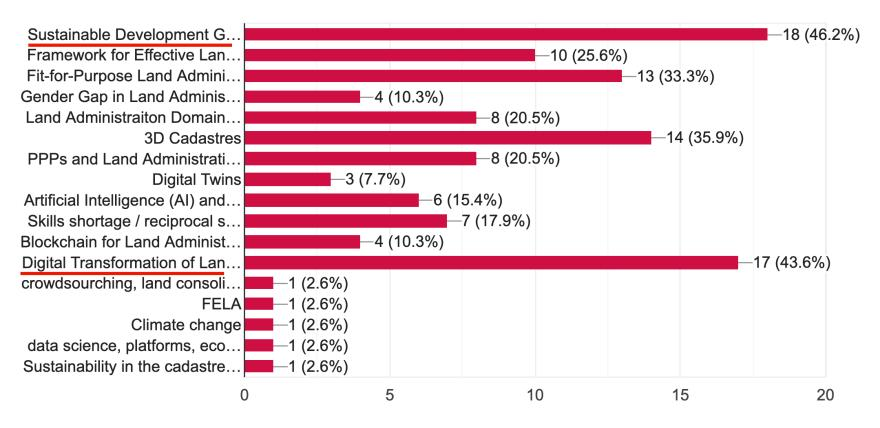
First, what are the most pressing land administration challenges your country faces? (Select your top 3)

38 responses

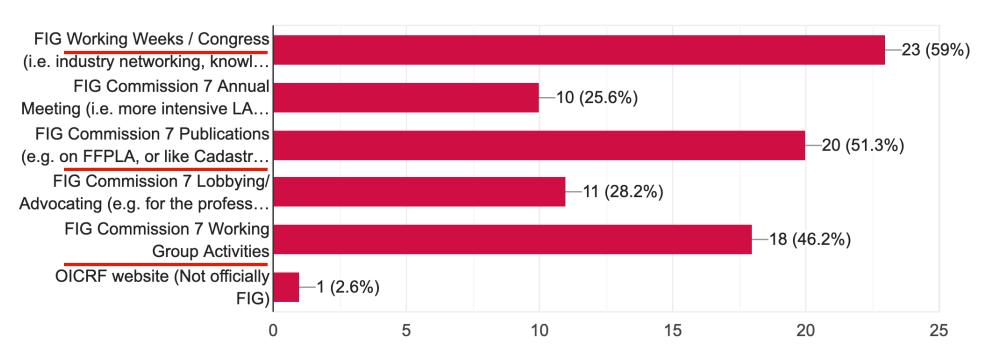


Second, what topics would you like to see Commission 7 focus on for the coming period? (Select your top 3)

39 responses

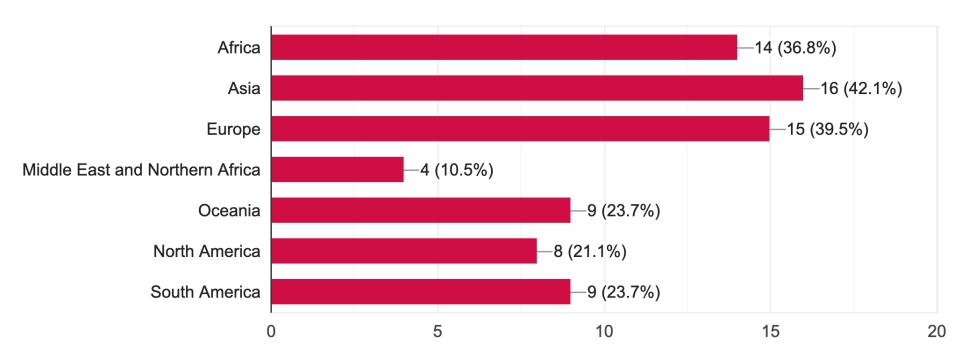


Third, what FIG activities or outputs are most useful in supporting your work? (Select your top 2) 39 responses



Fourth, what regions are you most interested to learn about in terms of land administration innovation? (Select you top 2)

38 responses



Potential Working Groups...

Women's Access to Land

- Support S4HL initiative and updating FIG Publication 20
- World Bank; Commission 1; esri

Framework for Effective Land Administration (FELA)

- Implementation; Country-Actions
- UNGGIM; Medici

Integrated Land Management via Digital Transformation

• FAO; Commission 8

Technology Innovation in Land Administration

- Digital Twins; AI; AFE; Cybersecurity Issues
- GLTN; UN-Habitat; Trimble

3D and LADM

- Marine / Land Use Planning
- TC2011, ISO19152, and OGC

Cadastral Template Reboot

- Indicators; Maintenance
- Land Portal; OICRF; Cadasta





- September 2022

- FIG Congress: final delegate inputs for 2023-26 workplan
- Working Groups + Annual Meetings + Ouputs

October 2022

Spain, Annual Meeting: first draft 2023-26 workplan

November 2022

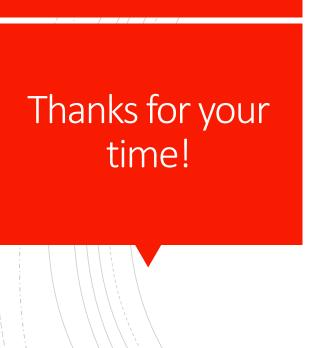
Abstracts/Papers for FIG WW 2023

January 2023

Kick-Off

May 2023

 FIG Working Week, Orlando: formal endorsement of 2023-26 Work Plan



- Look forward to your involvement in FIG Commission 7
- Reboot | Rejuvenate | Reclaim

Theme 1 Stand 4 Her Land (Administration)











Why?

- Women's participation and representation
- All aspects of LA continuing major issue
- SDGs 1 and 5

Who?

Victoria Stanley; Esther Mwaura-Muiru, Beth Roberts,
 'The Kates', Paula Dijksta, Marisa Balas, Linda Foster;
 Claire Buxton

- Linking FIG to S4HL, and other global initiatives
- Updating Fig Publication 24 (from 2001)
- FFPLA



Theme 2 Cadastral Intelligence and Innovation

UNIVERSITY OF TWENTE.



Why?

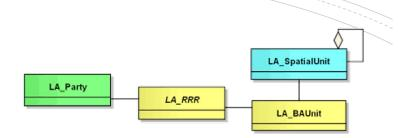
 Automation; Artificial Intelligence; Feature Extraction; 3D Data Capture; Indoor Mapping, Cloud-based mobile mapping; Cadastral Analytics

Who?

Mila Koeva, Linda Foster, Markus Koper, Jeroen,
 John Gitau, Danillo Antonio

- Collate emerging techniques, successes, challenges, best practices
- Next Gen FFPLA...?
- Linkages to ISPRS





Why?

- LADM 2.0
- 3D Land Administration

Who?

 Peter van Oosterom, Eftychia Kalogianni, Abdullah Kara, Chrit Lemmen; Commission 3

- ISO19152 contribute and inform developments
- Contribute to FIG Standards
 Committee and OGC





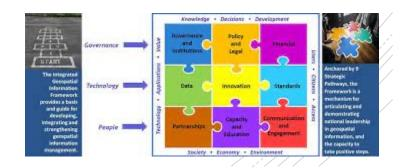


- FELA endorsed by UNGGIM in August 202
- Now for implementation: national-level

Who?

 UNGGIM Expert Group on LAM (Singapore Land Authority); Didier Sagashya; Eva-Maria Unger;

- FIG Publication on FELA Implementation
- Case stories
- Best practices





Theme 5 Integrating land tenure and land use



Why?


- Disconnection and silos = poor land management
- Digital transformation: the enabler
- SDGs: All?

Who?

Walter de Vries (TUM), Claudia
 Stocker (Smart Land Maps), Kwabena
 Asiama (KNUST/C8)

What?

Leverage and extend from FIG
 Publication FAO/FIG/UN-ECE, country cases, and good practices





Why?

- Cadastral Template a great resource, needing a sustainable reboot
- Do the indicators need an update?

Who?

 Wambayi Wabwire, Laura Meggiolaro, Charl-Thom Bayer, Frank Pichel, Daniel Steudler, Jaap Zevenbergen, Others (e.g., UniMelb)

- Stakeholder re-engagement
- Gap assessment
- Solution proposal/implementation

