

## Tasks of State Geodetic Administration

Nikola Vučić, Ph.D

FIG commission 7
Sevilla 2022



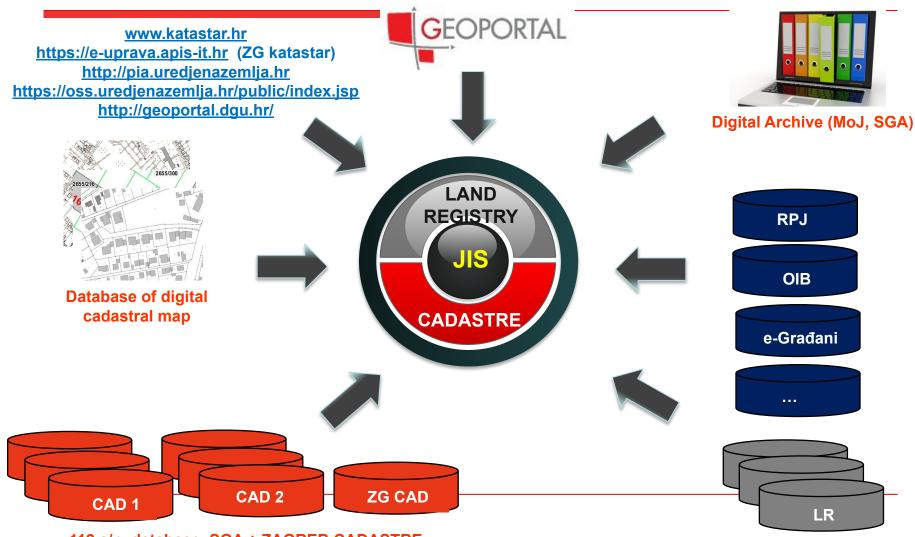
#### LAND ADMINISTRATION IN CROATIA

- Two registers CADASTRE & LAND REGISTRY
- 112 cadastral offices + Cadastre office of City of Zagreb dqu.qov.hr
- □ 107 land registry offices
- The responsible public authority institutions are the State Geodetic Administration (for the cadastre) and municipal courts (for land registry).
- □ Lincesed surveyors <u>www.hkoig.hr</u>
- Lawyers and notaries



# Joint Information System



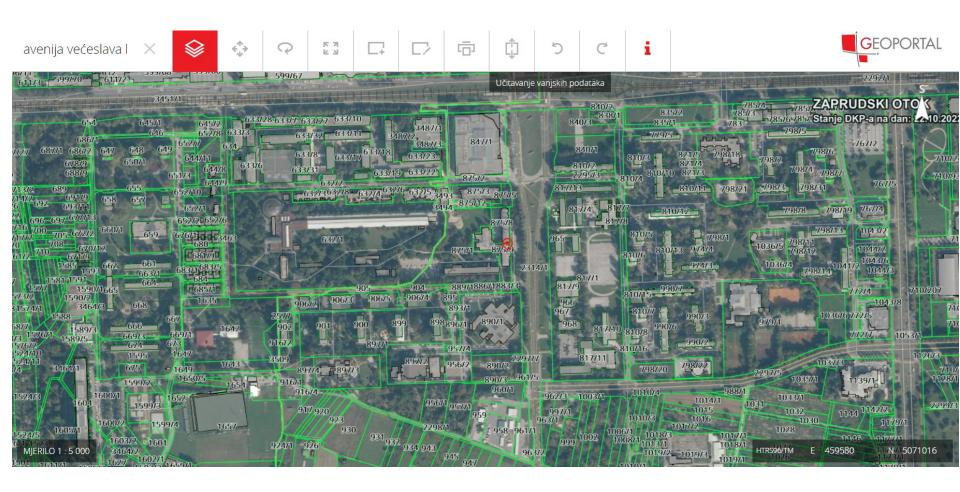


112 a/n database SGA + ZAGREB CADASTRE

107 database of Land Registry




# Geoportal DGU geoportal.dgu.hr





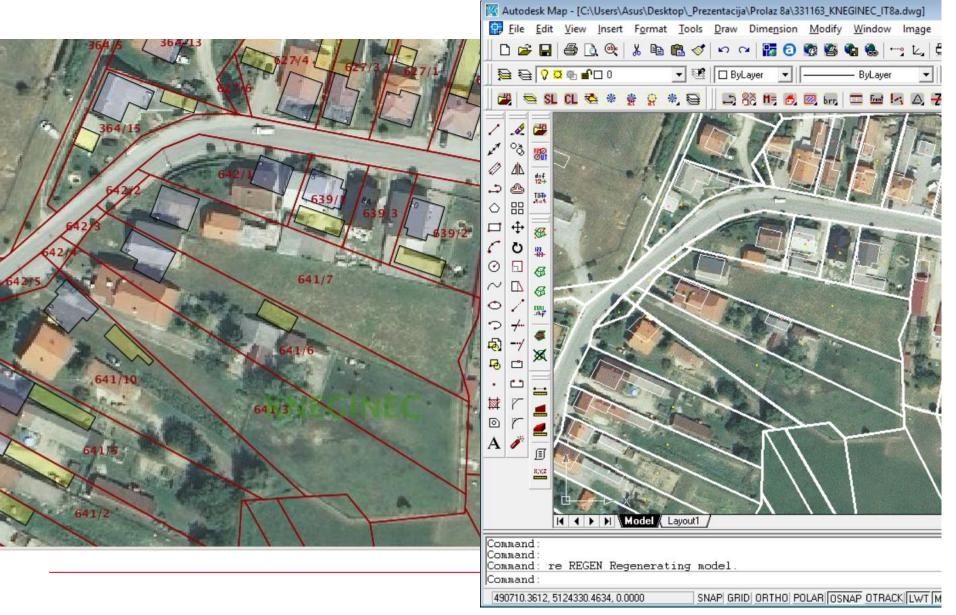
### **BUILDING CADASTRE – new evidence**

### **Building cadastre**



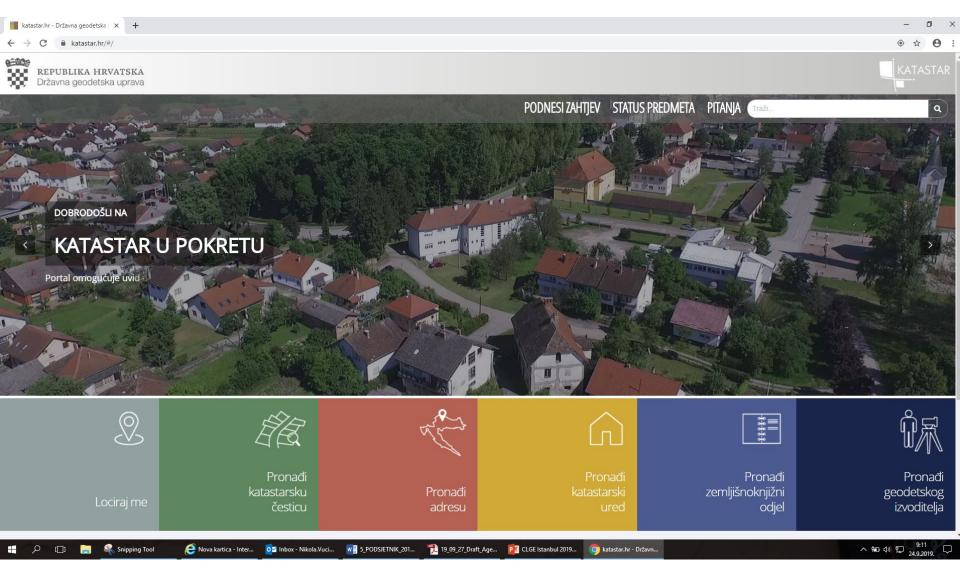
### CADASTRAL MAP HOMOGENIZATION





### Web service WWW.KATASTAR.HR





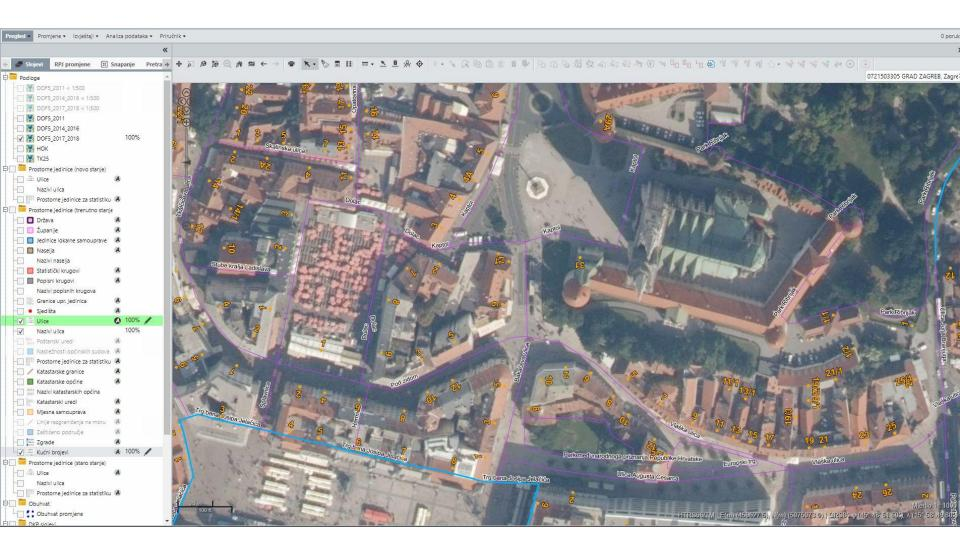
### Web service WWW.KATASTAR.HR



- Locates the user on the cadastral parcel on which he is located
- ☐ Shows all <u>cadastral</u> data of cadastral parcel (area, owner, usage, graphical representation...) for the whole Republic of Croatia
- Enables search by cadastral parcel, address, spatial unit or geographical name
- Provides additional information of (nearest) land registry offices,
   land surveyors and cadastral offices

# **Register of Spatial Units**







# Number of Spatial Units

Broj županija/Grad Zagreb  Broj jedinica lokalne samouprave (gradovi i općine)  Broj jedinica mjesne samouprave  37  Broj katastarskih općina  34  Broj naselja  67  Broj statističkih krugova
Broj jedinica mjesne samouprave 37  Broj katastarskih općina 34  Broj naselja 67
Broj katastarskih općina 34. Broj naselja 67.
Broj naselja 67
Broj statističkih krugova 135
Broj popisnih krugova 2920
Broj ulica i trgova 538
Broj evidentiranih kućnih brojeva 16584

Izvor: Registar prostornih jedinica Državne geodetske uprave na dan 01.09.2022.

# National Spatial Data Infrastructure (NSDI)



In the Republic of Croatia, the National Spatial Data Infrastructure (NSDI) is defined by the National Spatial Data Infrastructure Act (56/2013, 52/2018, 50/2020). According to the said Act, the State Geodetic Administration has the role of the National Contact Point and is, among other things, responsible for the establishment, maintenance and development of the NSDI Geoportal. The NSDI Geoportal is the starting point for access to spatial data sources of the Republic of Croatia, which are part of the National Spatial Data Infrastructure pursuant to the Act. It is available

http://geoportal.nipp.hr

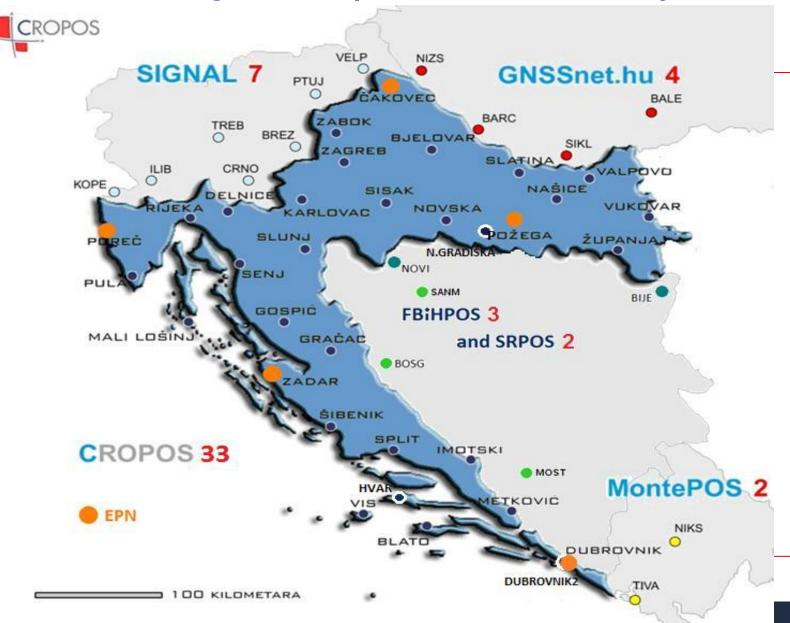


## **Utility line cadastre**

- Producing new IT system for whole country (for digital data of utility line cadastre)
- Project finished in 2020 and for the first step data from 3 county will be import in this system
- □ EU funding project (12.3 millions HRK)
- Data entry into the system for other counties are in process



# **CROPOS system (CORS stations)**



# **Utility lines system ski.dgu.hr**





# **New cadastral surveys**



COUNTY	Whole cadastral municipalty	cadastral municipalty zone	Public display	confirmed survey report	Survey report in process of review	Survey	Total number of cadastral municipialties
Bjelovarsko-bilog orska	5	2	2	0	0	0	7
Brodsko-posavska	13	0	2	0	0	0	15
Dubrovačko-neret vanska	14	0	11	10	0	0	35
Grad Zagreb	2	2	3	0	0	1	6
Istarska	7	0	4	11	0	0	22
Karlovačka	9	0	3	0	0	0	12
Koprivničko-križe vačka	12	0	4	2	0	0	18
Krapinsko-zagors ka	2	0	2	0	0	0	4
Ličko-senjska	3	2	2	3	0	0	8
Međimurska	9	0	1	0	0	0	10
Osječko-baranjska	33	0	4	5	0	0	42
Požeško-slavonska	18	0	2	2	0	0	22
Primorsko-gorans ka	20	5	9	17	1	0	47
Sisačko-moslovač ka	15	0	2	0	0	1	18
Splitsko-dalmatins ka	5	1	10	11	0	0	26
Šibensko-kninska	0	0	3	0	0	0	3
Varaždinska	11	0	2	0	0	0	13
Virovitičko-podrav ska	8	0	2	2	0	0	12
Vukovarsko-srije mska	6	0	0	2	0	0	8
Zadarska	32	0	19	16	0	0	67
Zagrebačka	25	1	5	1	0	1	32
TOTAL	249	13	92	82	1	3	427
TOTAL	262		/-	02	•	J. Company	.27

# MULTI-ANNUAL PROGRAM OF CADASTRAL SURVEYS' CONSTRUCTION AREAS FOR THE PERIOD 2021-2030

- Multi-Annual Program of Cadastral Surveys of Construction Areas for the Period 2021-2030 determines the areas in which areas cadastral surveys will be carried out, real property cadastre activities and tasks and renewal or establishment of land registers, manner and deadlines, holders and participants in the implementation, methods of their financing and other issues important for the implementation of the program.
- □ The main goal of the program is the establishment of the real property cadastre cadastre and renovation or establishment of land registers based on cadastral surveys for real property in construction areas in the Republic of Croatia.



# MULTI-ANNUAL PROGRAM OF CADASTRAL SURVEYS OF CONSTRUCTION AREAS FOR THE PERIOD 2021-2030

- □ Sub-program A) Renewal of cadastre and land registers for construction areas in the Republic of Croatia
- Sub-program B) Completion of the started procedures of cadastre and land registry renewal
- Sub-program C) Harmonization of areas and boundaries of cadastral municipalities
- Sub-program D) Ensuring the functioning of integrated information systems in the function of the spatial management policy of the Republic of Croatia.



#### Recent scientific paper about disasters in Croatia





Article

# Importance of Official Geodata in Disaster Risk Management—Case Study of Croatia

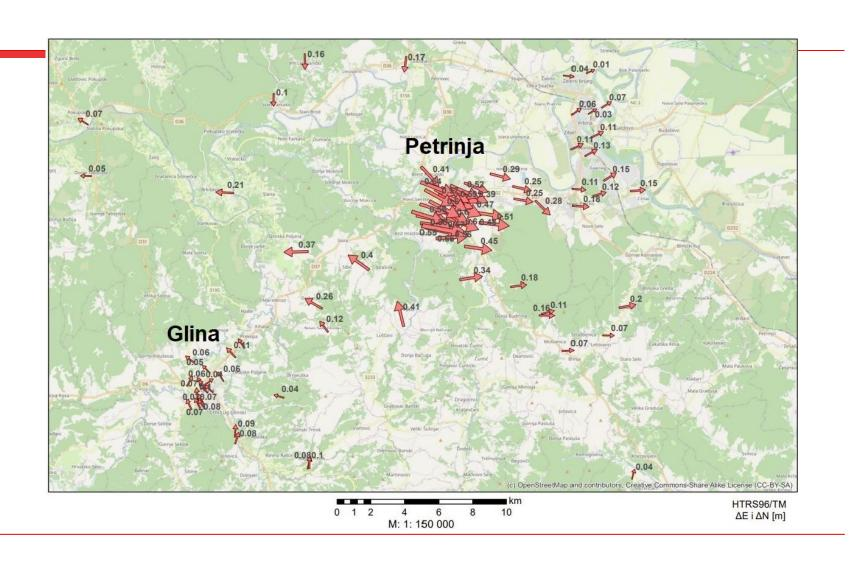
Nikola Vučić 1,\*, Vlado Cetl 20, Damir Šantek 1 and Mario Mađer 1

- State Geodetic Administration, 10000 Zagreb, Croatia; damir.santek@dgu.hr (D.Š.); mario.mader@dgu.hr (M.M.)
- Department of Geodesy and Geomatics, University North, 42000 Varaždin, Croatia; vlado.cetl@unin.hr
- Correspondence: nikola.vucic@dgu.hr

# How Utility lines cadastre can help in disaster management?



### Disasters in Croatia - EARTHQUAKE





### Disasters in Croatia - EARTHQUAKE



Consequences of the earthquake in Petrinja city on 29<sup>th</sup> December 2020



### APPLICATION FOR PETRINJA EARTHQUAKE 2020



### **APPLICATION FOR PETRINJA EARTHQUAKE 2020**







## THANK YOU FOR YOUR ATTENTION!

nikola.vucic@dgu.hr

