





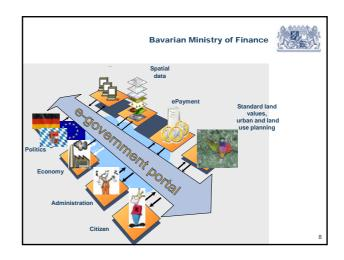
• Visualise all spatial data which are important to the economy: "BayernViewer for the economy'


1

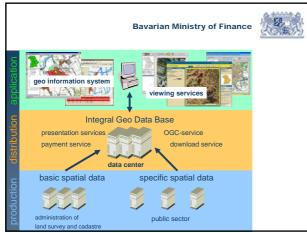


Strategy of the e-government portal in Bavaria

- Realisation of an e-government portal as a part of the Bavarian e-government strategy started in 2002
 Combining all the internet services of the governmental and
- municipal administration and provide a common access
- A higher efficiency within the government administration will be obtained as well as a higher productivity of the entire economy
- All level of administration, starting from the municipalities up to the EU authorities shall be included
 The excited of the excite
- The spatial data portal is a basic part of the e-government strategy in Bavaria





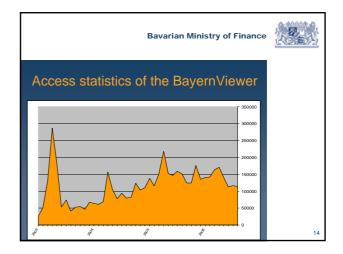




Bavarian Ministry of Finance

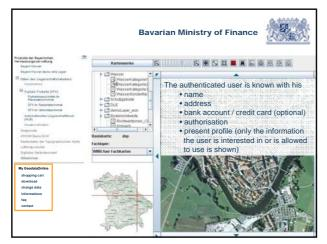
Procedure

- The BayernViewer is a basic component in the Bavarian government
- all available spatial data of public authorities will be shown in the BayernViewer
 Concept of authorisation (data protection)
 - profile
- Services of the e-government portal like
- e-payment
- authenticati
- will be used









Bavarian Ministry of Finance



19

Looking ahead

With the **BayernViewer** and the **Integral Geo Data Base**, Bavaria is on the top of the activities in creating a Spatial Data Infrastructure. The Land Surveying Administration is providing a major contribution to the e-government in Bavaria and takes responsibility for providing actual, standardized and well structured data.

