

CEDO

CEDD

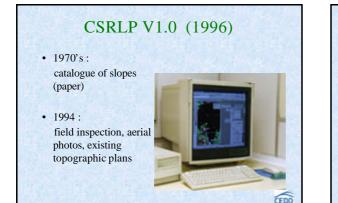
Slope Safety Division

- Oversee Slope Information System (SIS)
- 1. Slope field data, <u>digital slope map</u>, landslip incident, geology,
- 2. Slope Types (8 Nos.)

Survey Division

- Oversee Computerized Slope Registration and Location Plan (CSRLP) System
 - digital slope map
- Support Squatter Slope Information
 System
 - data analysis

CEDD

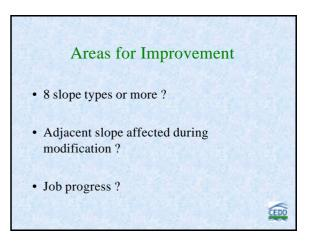


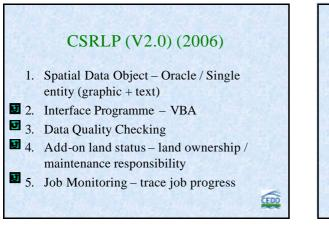
5 Main Functions (1996) Slope Registration – unique slope no. (e.g. 11NE-A/FR88) Plan Production – interactive/batch Data Retrieval – sheet no./slope no./slope type/extent of area System Administration – access authority/backup

CEDO

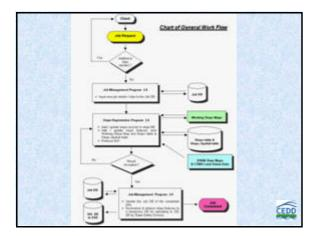
5. Network Administration


CSRLP	V1.0 1996
Hardware	and a second
Server	P100 Deal CPU 64 MB 9 GB HD
Workstation	P100 Single CPU 32 MB 1 GB HD
Perpherals	A0 digitizer
Backup	4GB 4mm tage drive
UPS	10 minutes
Software	- NT Networking and operating system - NT MicroStation - NT Geographics - NT Oracle 7 RDBMS
Link to SIS	Ti






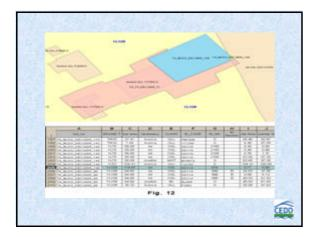
CIND-	V1.0- 1996-	V3 b- 2005-
Hardware-	Merry .	anne -
-Seren:	9100 Dug/CFU- 54 MS- 9-GB-4D-	Xeon 3.2 GBa (Deal-CPU)- 3 GB = 100-GB -
Wukatake	9100 Sagle CPU- 12 MB- 1-GB-HD-	112 MD- 112 MD- 146-08-82-2
Propherals-	AD-digition++	Calcony 14400 AD Agazare 10:4450 do Colour Lawder Printeo- Fonseet
Jake-	408 4em tipe driver	16 OB tape drive-
1085-	10 minute s-	12 maater-
P. 10770	4	<i>e</i>
latteres -	- 187 Monorthag and operating spream - 187 Monorthan - 187 Counter - 187 Counter - 187 Counter 	Memoral Wandow 2000 Server - Manoral Wandow 2000 Server - Wandow 200 for Webstationar- - Oracle Satespace Spi - Maccollators Wo 2004 - Maccollators Wo 2004 - Maccollators Woods - ArcGreve Backop Agrat for Oracle - ArcGreve Backop Agrat for Oracle - ArcGreve Backop Agrat for Oracle
448 TO 5257	The	TU-























CEDO







