
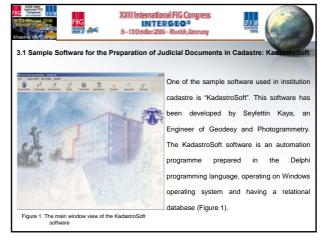



errors to a minimum and the results obtained will be illustrated.












directorate, technicians and the experts. Also, it is possible to backup and index the files at will by following the steps in the menu (Figure 2).

After these operations of definition comes the 6 cadastral operations menu where the actual operations of institution cadastre are conducted (Figure 3).


FIG	INTERGEO <sup>®</sup> DIA Otdber 2006 - Munich, Germany
Dooya      Kadastro Işlemleri Bilgi ve	Kadastro fplenieri ) Digi ve Belgeler Genelg
2 Yeri Iş Dosyası (Chil+N)	R Cad Verlerini Oku
1 Dosyasi Chu (Chi+O)	💓 Kadastro Tutanag 🔹 +
15 Dosyalarını Birleştir	Senetuiz Deteri
Cn Düşük Harç Oranı	A Listeler •
Siddarlok Bilgileri	
Vgoderma Ayarlan	Egynet Takde Listesi
Ada No Ella / Sil / Duzek	Barder +
Intrisyerier	Een klastera
Ant Multar ve Dirkspler	Aslu / Bag Cetvell
C Bu Dette Linaevilde	Tapu Kötüğü Cilt / Sayfa Düzenle 🔸
C Evogram Hakkanda	Tagulari Yazde
indegleme / Dosvalari Düzenle	Charklifler Latters
Vecletjeme	Malk Listesi / Bigi / Sorgu / Yazdr
Cése	Tapyya Aktaniacak Verleri Cluştur 🔹



practice, these registers are written by hand as big and small registers. The small land registers are also sent to district directorates while the big ones are processed in land registry directorates.

It is also possible to form cadastral records in accordance with the regulations through entry of information page by page and line by line that conform to standard printed forms in determining real estate in the entry menu (Figure 4).





Increasing the number of such software which will accelerate cadastral services and bring solutions to problems is a national service.

