

The role of cadastral system for the good land administration in Korea

2006. 10. 12

Lee, Young-Ho

Contents

- Background
- · Activities in land and cadastral organizations
- Problems and issues in Land Administration
- Role of the cadastral system for LA in Korea
- Conclusion

() 대한지적 끝사

Background

(마한지적곱사

- · People demand faster and better LA services
- Limitation for good services in current cadastral system
- · Lack of collaboration between land organizations
- Cadastral organizations have a role of reliable cadastral data to the Public sectors and private sectors

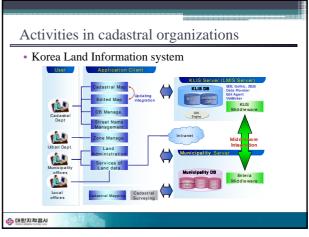
Activities in land organizations

E-Government

- Innovative and better services public and businesses
- The vision and goals are enhancing services and governance
- Building an infrastructure for e-Government
- Cadastre and land registration at government sectors has been constructed Information system based on GIS under sharing data for public sectors and citizens

() 대한지적몹사





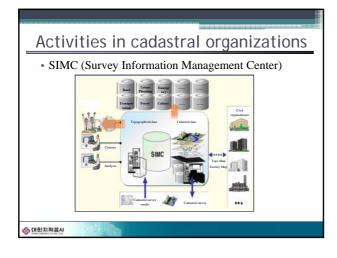
Activities in cadastral organizations

아 대한지적 곱사


- RPIMC (Real Property Information Management Center)
 - RPIMC provides an assessment of total property taxation such as land and buildings by collected the property tax from each municipality
 - This system is linked with the number of data such as a cadastre, citizen, land value and property tax

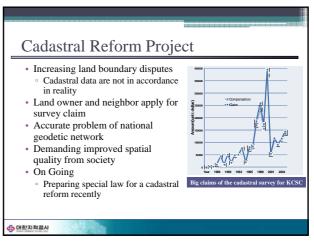
Activities in cadastral organizations • Total Survey System i big to the system i b

() 대한지적 김시



Problems and Issues in LA Construct independent systems without standardization under NGIS policy Not an active meeting between land organizations Current processes similar to traditional way Traditional inspection process in the cadastral survey Disconnected cadastral system and land registry system Consumed time and cost to both the public and private sector





Role of the cadastral system for LA

- Leading role among land administration in KoreaImproving spatial quality of cadastral data based
- measurement

 Develop a SIMC based on survey record
- Provide accurate cadastral data for the geo-market
- Creation a working group for developing geo-policy and standardization between land organizations
- Capacity building
 - Sending staff for studying abroad
 - Developing a training system such as GIS, digital Photogrammetry, RS etc.

() 대한지적 몹사

Conclusion

(대환지적 문사

- The systematic management of the land will enable and help to make right administrative decisions
- Improving spatial quality based on survey records should be supported a basis of establishment of a good land administration in Korea
- Cadastral system will be guaranteed transparent information and provided integrated spatial data for possibility of multiple analyses

