



# The Location and Positioning of Buried Pipes and Cables in **Built Up Areas**

Dr. Gethin Roberts, Dr. Xiaolin Meng, Mr. Ahmad Taha and Mr. Jean-Philippe Montillet Institute of Engineering Surveying and Space Geodesy The University of Nottingham, UK

> www.mappingtheunderworld.ac.uk www.nottingham.ac.uk/iessg Gethin.roberts@nottingham.ac.uk



## **Overview**



Nottingham

- Problem
  - Massive network of buried services, 4million km
  - Need to know asset location for planning and maintenance
  - Many databases, varying accuracy and provenance
  - ~4M street openings p/a
  - Direct costs of £1B p/a
  - Indirect costs of £3B p/a
  - Old assets, many laid in Victorian times



## Overview



- Mapping the Underworld - UK EPSRC "Sandpit" project
- VISTA: result of larger UK DTI technology bid
  - ~£900K government funding
    - Leeds ~£629k, Nottingham ~£268k
  - ~£1.4M industrial input



### Mapping the Underworld



The University of Nottingham

- **EPSRC Funded**
- £1 million programme
  - Buried asset location, identification and condition assessment, multi sensor
  - Mapping and positioning
  - Knowledge and data integration
  - Enhanced methods of detecting buried assets
  - MTU Networks
  - Bath, Birmingham, Leeds, Nottingham, Oxford, Sheffield, Southampton



#### **DTI VISTA**



- Stakeholders
  - Severn Trent Water, Thames Water, Transport for
  - Ordnance Survey, Yorks Water, BT
  - United Utils, Anglian Water, Transco
  - Three Valleys Water
- Contractors and Equipment Manufacturers

  Leica, Ewan Group, Adien

  Scott Wilson, Jacobs
- Umbrella organisations and Professional Bodies
  UKWIR (Lead partner)
  NJUG, Pipeline Industries Guild, Inst. Civil Engineers
- Universities
  - Leeds, Nottingham
- 21 so far and still growing ...



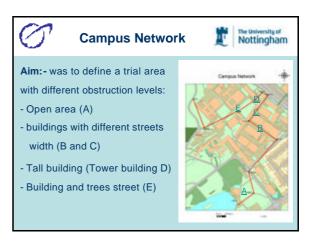
#### The Vision



Nottingham

- · Aim: Swift, safe, cost-effective streetworks
- · Several novel approaches
- Enhances existing approaches
- Integrating systems
- · Precise positioning in built up areas







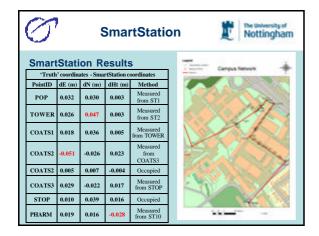






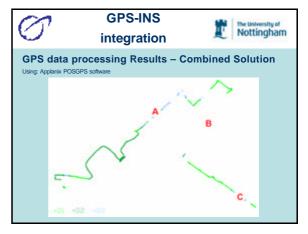


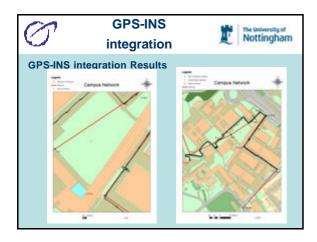


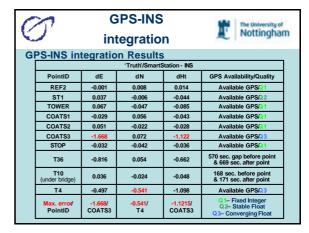
















- · "Mapping the Underworld"
  - -running since mid-2005
  - -Workshop 14 Sept
- VISTA
  - Contract arrangements continuing
  - Running since Jan 2006
  - -4-year timeline
    - Most effort intended in first 3 years
    - Dissemination/exploitation continues in 4<sup>th</sup> year.

