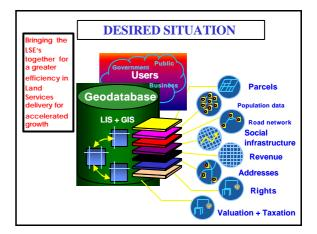


Brief Overview	4
 Land is traditionally believed as being inherited from the ancestors and held in trust for future generations 	
 Over 70 percent of land is owned by stools/skins, families 	
 Government usually acquire portions through Legislative Intruments (LI's) for specific projects 	
Land Policy in place since 1999	
Access to land information relatively cumbersome Titling and other relevant delivery services still carried out	
manually (few done digitally) Land market not as viable as expected	
Women have less assess to land .	
 Several agencies involved in the Land administration process 	



LAP-General Overview

Iniatiated due the infficiencies in the system Overall Objective-

... to reduce poverty and enhance economic and social growth by empowering security to tenure, accelerate access by the populace to land and fostering effecient land management by the develpment of effecient system of land titling, registration and administration....

	Project Components	AT
0 0	Harmonizing Land Policy & Regulatory Framework Institutional Reform & Development	
	2.1 Restructuring Public Land Sector Agencies (LSE's) 2.2 Decentralizing & Strengthening of Land Adm. Services 2.3 Strengthening Customary Land Adm Participatory	
	2.4 Strengthening Private sector institutions 2.5 Strengthening Land Adm. & Management & Research Institutions eg KNUST–Geomatic, Planning Depts, etc	
€	Improving Land titling, registration, valuation & information system	
4*	Project Management, Monitoring & Evaluation	2006

Sub component objective

 ... to establish a single and integrated unit that wholistically

 administer and manage all land delivery information services

 -popularly referred to as a ONE-STOP-SHOP (OSS)

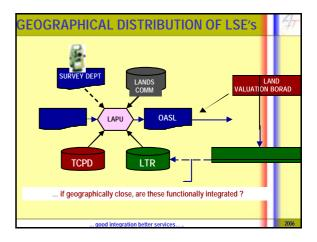
 This means combinig all existing six Land Sector Agencies (LSE's)

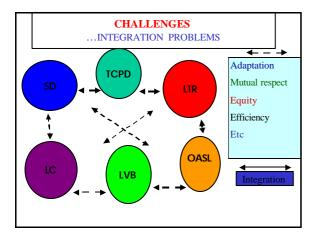
 LSE's (established by Government)

 Survey Department (SD)
 Land Title Registry (LTR)

 Lands Commission (LC)
 Town & Country Planning Dept(TCPD)

 Land Valuation Board (LVB)
 Office of the Adminstrator of Stool Lands(DASL)







MONITORING & EVALUATION

INDICATORS

- 1. Cost & time of processing of land documents reduced
- 2. Land litigation cases reduced considerably
- 3. Revenues to local & central government increased
- 4. Loans & mortgages secured by titles increased
- 5. More women having titles to land
- 6. Etc.

