XXIII INTERNATIONAL FIG CONFERENCE Munich, GERMANY 8 – 13 October, 2006


01/11/2006


## Ghana's Millennium Challenge Account (MCA) and the Land Component:

## A Holistic Approach?

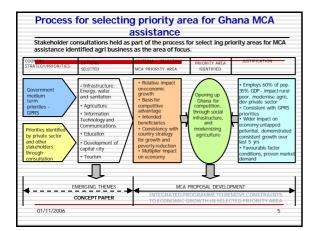
Dr. Isaac Bonsu Karikari

MCA Core Team Member











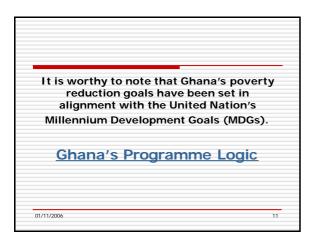
Before discussions: Presentation of customary drinks - Awutu Traditional Council




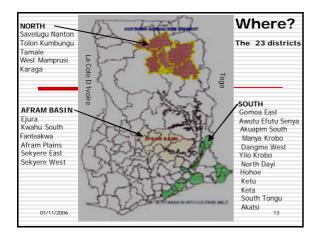












Why? The Rea	ason:	
users and (higher v	ve tenure security d to facilitate exp value) agriculture n MiDA Interventi	land to investors
01/11/2006		14

v? Approach:	
systematic demarcation and registration of rural lanc et: 9 Districts) - Begins in Year 1, Q 1;	d rights
ge in applied analysis, training and outreach jins in Year 1, Q1;	
tate land transactions by providing on-demand servic icts) - Begins in Year 1, O2; and	ces (Target: All 23
ove the circuits courts ability to process land dispute get: 10 circuit courts) - Begins in Year 2.	cases
e: \$2,790,000 for Year 1 out of total of \$10,68 he Five-Year Compact period.	88,000: (i.e. 26%)
]•	at: 10 circuit courts) - Begins In Year 2. \$2,790,000 for Year 1 out of total of \$10,68 e Five-Year Compact period.

When?	
The Roll-Out Plan for Title Pilot	
01/11/2006	16

How? The Indicators (M&E):
Number of days to conduct a land transaction reduced (50% decrease from baseline – year 2)
Percentage of agric land covered by titles introduced and increased (100% increase from baseline – Year 5); and
Number of disputes over property rights successfully mediated (30% decrease from baseline – year 3).
01/11/2006 17



Compact Project Summary						
Description	Year 1( US \$million	Year 1(US \$million	Year 1(US \$million	Year 1( US \$million	Year 1( US \$million	Year 1( US \$million
Agriculture Project	32.6	47.1	70.3	65.1	25.9	241.0 10.688 (LAND)
Transportation Project	14.8	20.1	20.1	35.4	43.1	143.1
Rural Services Project	15.6	21.1	30.5	34.1	-	101.3
Administration of Program & Audits	8.8	8.8	10.0	10.3	8.7	46.6
Monitoring & Evaluation of Program	3.0	3.0	3.0	3.0	3.0	15.0
TOTAL	74.8	100.1	149.2	155.6	67.3	547.0

	ojeet De.	sign Sum	mai y
Objective	Key Outcomes	Data Collection Strategies	Critical Assumptions
Economic and social growth enhanced; poverty reduced by improving access to land: availability of	Increased household incomes and reduction in poverty in pilot areas reduced.	ISSER/Other baseline socio-economic impact studies.	Government.MiDA/MCC retain poverty alleviation as a key priority.
credit facilities and enhanced land tenure security.	Transparency checks and balances and participation procedures by traditional authorities/land owners adopted.	Consultation workshops, forums and durbars) reports.	MiDA will be committed to developing participatory processes in all activities.
	Sustainable land use planning and management practices developed.	Survey Dept Sectional Plans and District Assemblies statutory planningreports	The District Assemblies will continue to support MiDA efforts at poverty alleviation and facilitate access to land.
	Time and transaction costs of processing land documents reduced.	Intermediaries (OSS) progress reports.	MiDA will be committed to facilitating unimpeded access to land, especially to investors.
	Land titles obtained by farmers increased.	Cadastre.	LAP will continue to assist in covering pilot areas with titles.
	Loans/credit facilities secured through titles in pilot areas increased	Farmers' cooperatives meeting minutes.	Commercial Farmers, MOFA and the formal Banks will help farmers secure credit and inputs.
	LIMS designed and	Base maps and attribute	LIMS will operate as a strong subset of



