
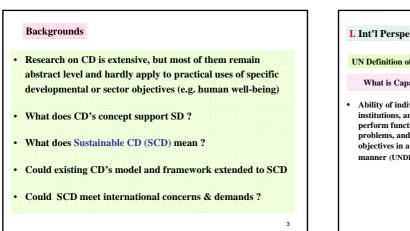
New Designs for Modeling Sustainable Capacity Development: Concepts, Methods and Contexts


By Jaeik LIOU

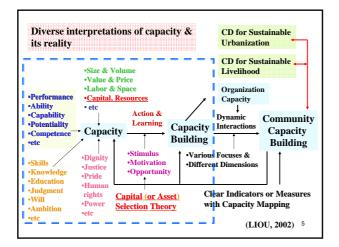
Korea

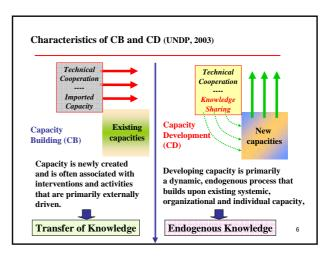
Oct 8-13, 2006 23rd FIG Congress, Munich

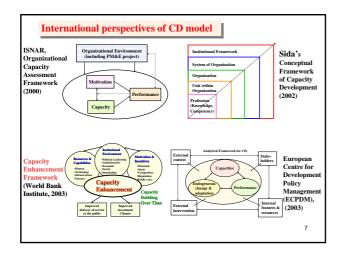


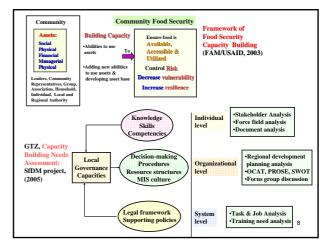


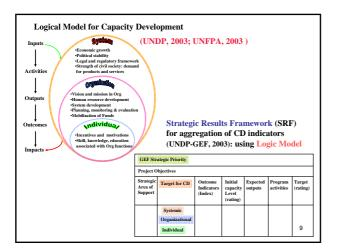


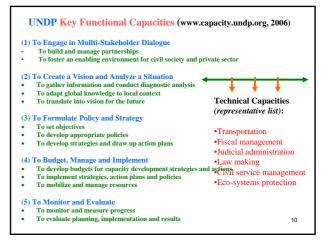


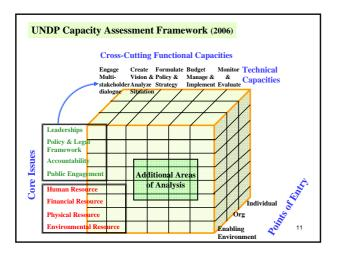





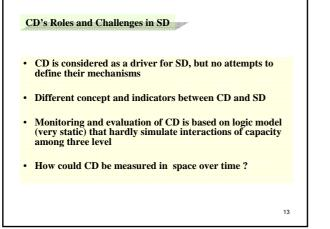


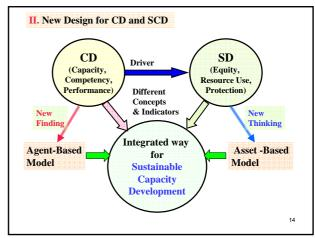


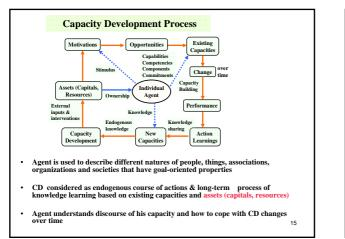


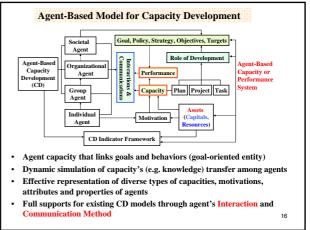


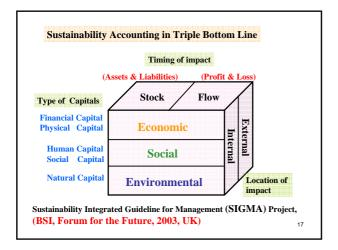


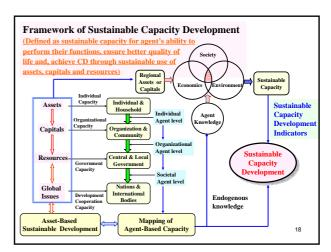






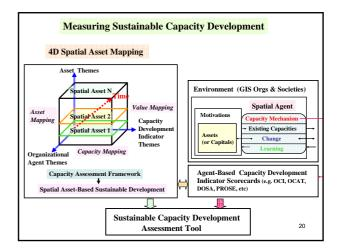






III. Spatial Asset Mapping for Measuring SCD

- An asset becomes capital when it is invested. Capitals are considered to be stocks of assets.
- Asset Mapping is a process to identify the strengths of individual, community, and society, and records these strengths in a <u>Asset Map</u> <u>Database</u> as a tool for Community Capacity Building
- Capacity = Asset (or Capital)+ Agent (Use, Business, Application, etc) based on <u>Asset (or Capital) Selection Theory with Simulation of</u> <u>Capital Flow</u>
- Spatial Asset Mapping is composed of Asset Mapping, Value Mapping and Capacity Mapping that provide full support for CD and SCD



	UN Model	Research Model
Definitional Capacity Measures	Ability of Individual, Organization & Society	Asset (Capital)-Based with Selection Theory
CD Methodology	Logical Model	Agent-Based Model
CD Indicators	SMART (Specific, Measurable, Attainable, Relevant, Timebound)	Capacity of Assets and Agent's Ability
Capacity Assessment	Points of Entry, Core Issues Functional Capacity	Asset, Value, Capacity (Mapping)
Applicability	Static & Limited	Dynamic & Practical
Support for SD	Unidentified	Full support
Connection with GIS	No Linkage	Spatial Agent
Support for SCD	No Linkage	4D Spatial Asset Mapping with ABM21

Contributions and Applications

- New thinking of CD: Agent-Based Model
- New creations of SCD

19

- An integrated measuring tool for SCD: 4D spatial asset mapping
- Sustainable Livelihood: Poverty reduction. Asset development (UNDP, World Bank, etc)
- Sustainable Community Development & Community Capacity Building (UNHABITAT, UNEP, etc)
- Contribution to Int'l CD Research Groups: UNEP. UNDP, UNHABITAT, (DTIE), UNDP-GEF, World Bank, FAO, UNEP-UNCTAD (CBTF)
- New findings for Asset-Based Spatial Economy

22

