

# Towards Spatially Enabled Smart Nation



Dr. Victor Khoo, Senior Deputy Director, Land Survey Division



# Singapore - City in a Garden



Size - 719 sq km

Population - 5.5 million

Density – 7500/sq km



# Highly Populated - Well Organised





## Creating Space Above and Below













### Singapore Land Authority (SLA)

Limited Land • Unlimited Space



**Optimise and Manage Land Resource** 



**Administer Property Transaction System** 



**Manage Geospatial Information** 



### Cities of the Future



**Smart Sustainable Resilient** 





Source: Frost & Sullivan

- Singapore is building the World's first
   Smart Nation by <u>harnessing technology</u>
   and <u>gathering insights from data</u> to the fullest with the aim of
  - improving the lives of citizens,
  - creating more opportunities, and
  - building stronger communities.

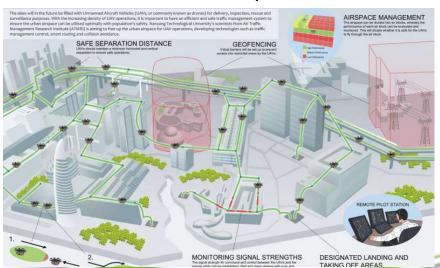
**Measurement + Prediction = Performance** 



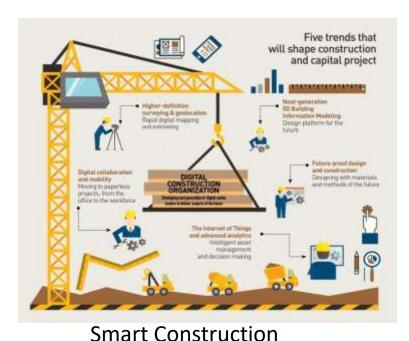
### **Smart Technologies and Applications**



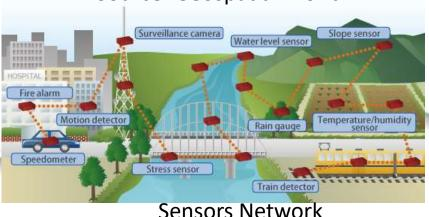
**Smart Mobility 2030** 



NTU Proposed concept for UAV air traffic management



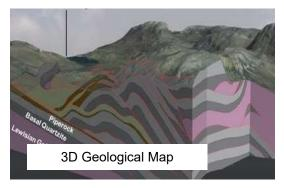
Source: Geospatial World







### Sustainable and Resilient



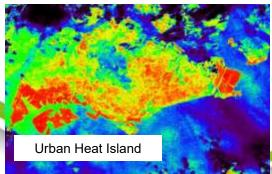


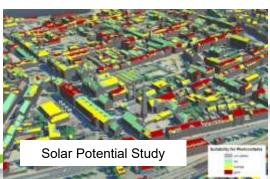

















# Digital Geoinformation for Cities of the Future







- Your Location (coordinates)
  - Coordinate system
  - Geodetic system
  - Differential GNSS services
- Your Surroundings (maps 2D+3D)
  - Cadastre Maps
  - Topographic Maps
  - Thematic Maps






### Role of Surveyors

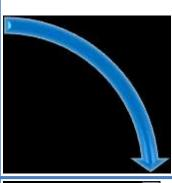
To create, maintain and provide <u>Digital</u>
 <u>Geoinformation</u> that underpins the
 development of a <u>Sustainable</u>, <u>Resilient</u>
 and <u>Smart</u> Singapore



### **Geomatics Framework**

- Establish and maintain survey reference system
- Define accuracy
- Deploy capturing technology





- Produce fundamental datasets
- Develop data models
- Develop and deploy modelling techniques and workflow



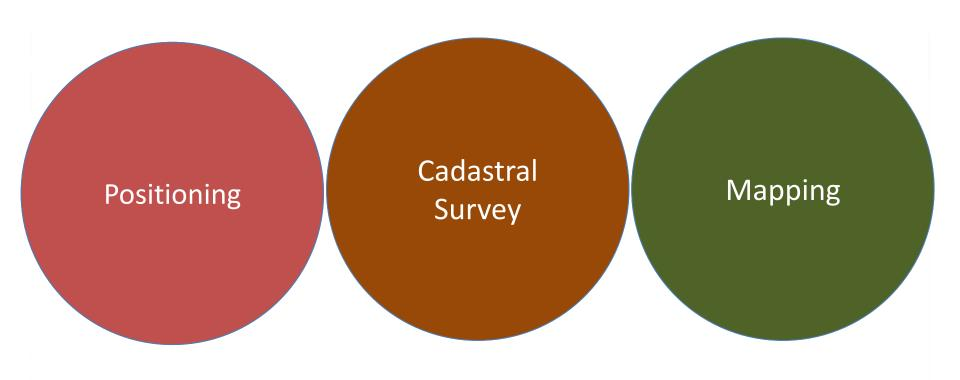
- Participate in solutionir
- Provide data services
- Create new thematic datasets



- Manage and maintainGIS and Database
- Detect changes and manage updating



### **Focus Areas**



Digital Database

Data Models

Standard

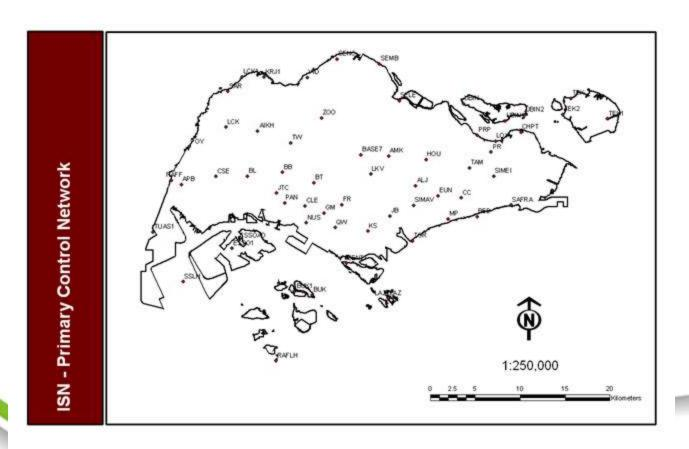



# National Coordinate System





# Integrated Survey Network (ISN) - Primary Control Network





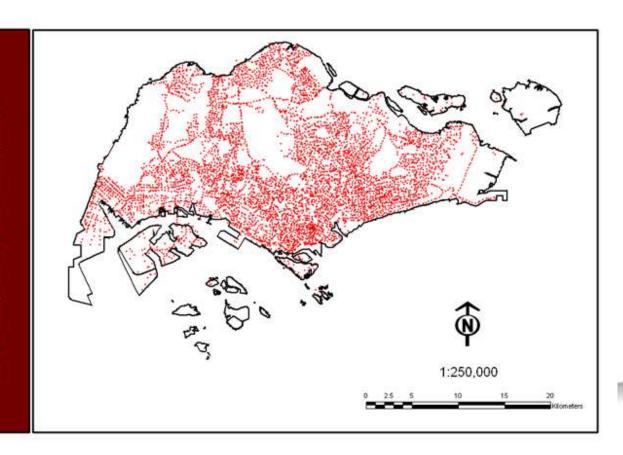






# Integrated Survey Network (ISN) – Secondary Control Network







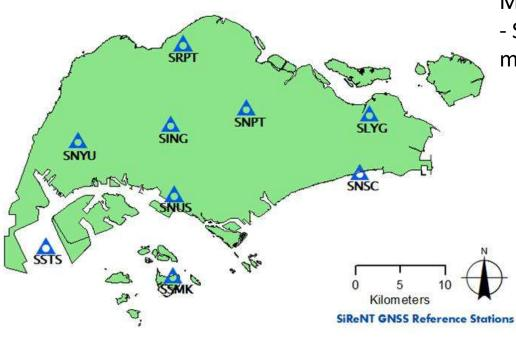








# SiReNT - Precise GNSS Infrastructure in Singapore



- National Reference System for Surveying, Mapping and GIS
- Support real-time precise navigation and monitoring





























# GNSS - Real-Time Kinematic (RTK)











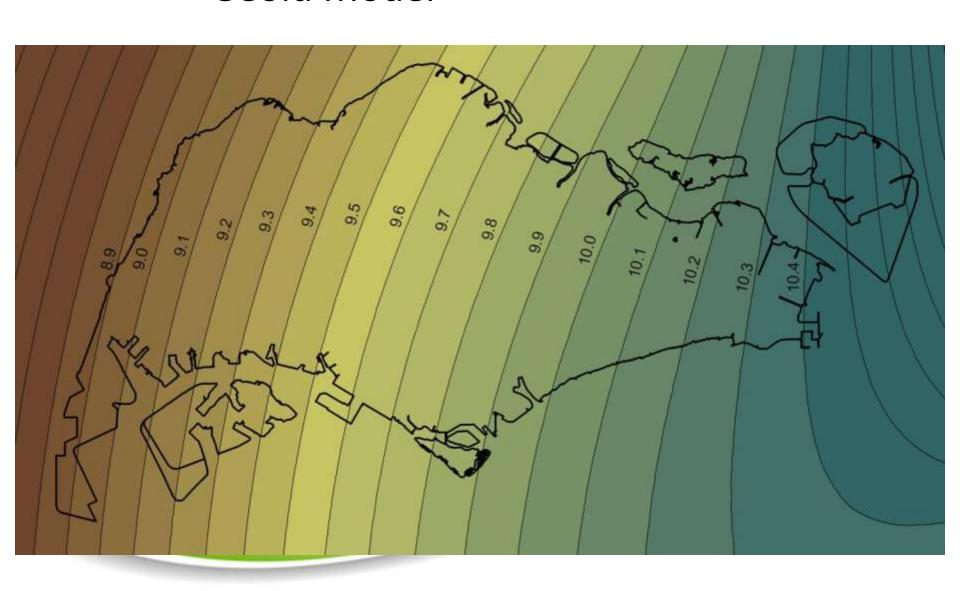








# Using GNSS for heights measurement - Geoid Model





### **Utility Assets Mapping**





 Using DGNSS as part of the Mobile GIS Data Capture System (MGDCS) under the Water Supply (Network) Department.





# Smart Construction - Height Monitoring



- Enforcement of height restrictions on a construction site
- Other methods mainly require line of sight to work
- Using RTK allows accurate machine height monitoring and enforcement





# **GNSS Assisted Piling System**

 Incorporated SiReNT into the development of GNSS assisted piling system.
















### Development of New Solutions

••○○○ M1 ❤ 90% ■

C2 BUSINESS

### SMEs partner scientists for novel solutions

A\*Star scheme allows companies to tap into R&D expertise

### Marissa Lee

A\*Star SME Day 2016 for Scients acarch (A er-friendly ogy that is



Land surveying firm SC Ang Consortium has joined forces with a senior scientist from the Agency for Science, Technology and Research (A\*Star) to develop a user-friendly satellite-based technology that is helping the firm cut its reliance on unskilled labour at construction sites.

By taking references from more satellites than the typical GPS, Sc. Ang's GNSS (Global Navigation Satellite System) gives surveyors an accuracy of 3cm with just one receiver instead of two, even under cloudy-skies. GPS has a more than 10m marris of error.

Dr Sivanand Krishnan, a positioning and localisation scientist, was seconded to SC Ang from A\*Star's Institute for Infocomm Research in 2014.



Dr Krishnan (second from right) explaining the system for land surveying that he helped SC Ang Consortium to develop. With him are A'Star managing director Raj Thumpuran (second from left) and Mr Iswaran (centre, with red tiel. They were at the annual SME Day organised by A'Star yesterday. 57 PHOTO NEO XIAGRIN

Dr Krishnan said yesterday: "There's a lor of satisfaction hecause we get to bring the product all the way to the end user, test it in the field, get feedback from them and improve on it."

SC Ang Consortium was one of about 30 small and medium-sized enterprises (SMEs) showcasing their innovations to about 1,000 vistors, scientists and other SME boues at the annual SME Day organised by A\*Sur yesterday.

Mr S. Iswaran, the Minister for

Trade and Industry (Industry), told the event that more SMEs should partner with A\*Star and other government agencies to embark on newinnovation protects.

Noting the challenges SMEs face in today's economic climate, Mr Iswaran said." The most robust strategy across all scenarios is really to inwest in our capabilities in terms of enhancing productivity and innovation capacity so that we are ready to seize apportunities when the upturn comes, which it will. One less-known scheme offered by A'Star is 'T-Up', or Technology for Enterprise Capability Upgrading, T-Up matches SMEs to scientists with the skills they lack, and the scientists are seconded to the SME to lead research and development.

A total of 620 scientists and researchers have been seconded to 340 SMEs bere since T-Upwas started in 2003, with A"Star paying 70 per cent of the researchers' salaries during the secondment.

The next phase for SC Ang Consor-

tium, said director Ang Soo Cheng, is for the surveyor to move from the one-man-operated model to a "no-man" operated technology, via remote monitoring and control.

THE STRAITS TIMES | WEDNESDAY, APRIL 6, 2016

And surveying just scratches the surface of what their new tech could be used for. With more refinements, the GNSS can be used for autonomous vehicle navigation or armoured vehicle training, Mr Angisaid.

maritee@sph.com.sg



### **Smart Crane for Precast Building**

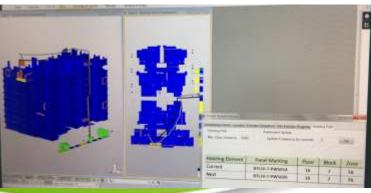






- Development of a DGNSS-BIM guided precast element hoisting system
- Made possible by introducing the RTK technique

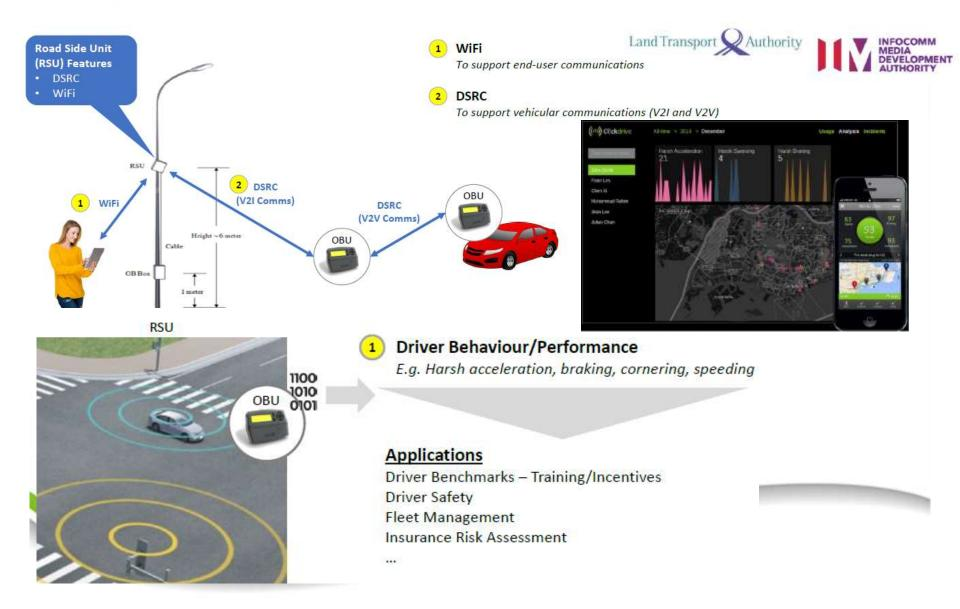








### **Location Positioning Pilot**





# **Unmanned Surveillance System**

SiReNT RTK supports the development of Unmanned Surveillance System







### Development of Driverless Vehicles









• SiReNT provides precise navigation capability for Self-Driving vehicle implementations in Gardens-by-the-Bay and LTA's Driverless Vehicle trials

Gardens By The Bay – Auto Riders

in One-North.





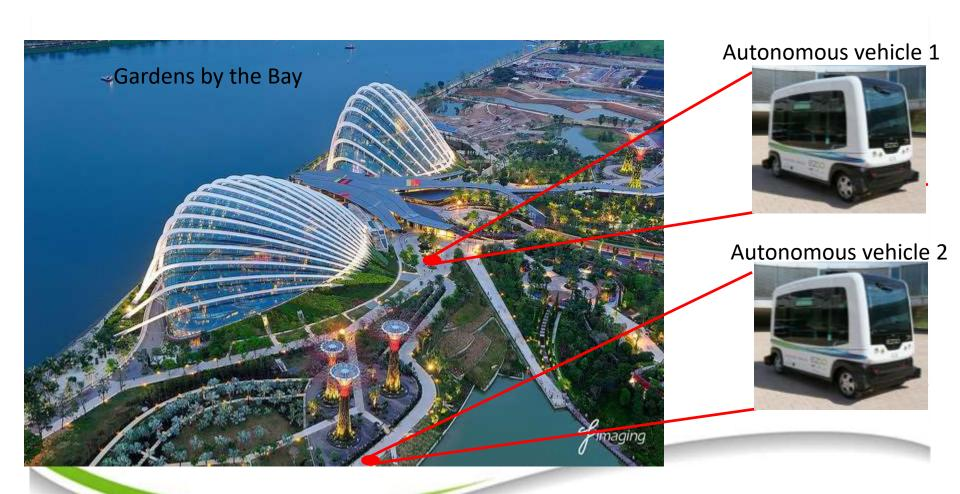


A\*Star – iiRAV Autonomous Vehicle





### Driverless Vehicles in Garden by the Bay



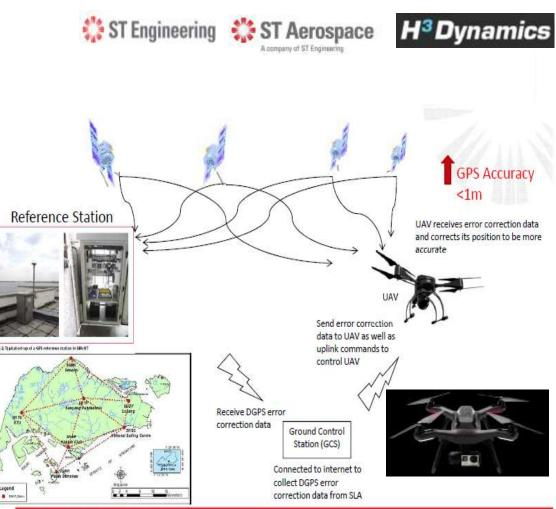
Requires accurate navigation and real-time localization (up to 0.2-0.5m accuracy).



# Drones Navigation (POC projects)

- Real-time autonomous navigation
- Post processing of flight path
- Post processing of data acquired from flight







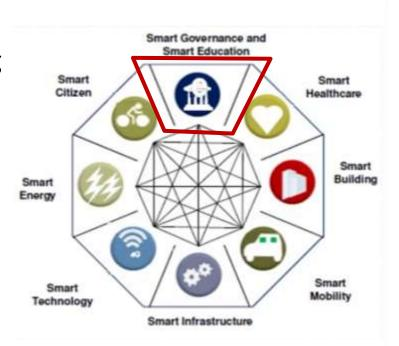
### **Smart Cadastre System**

### What is Smart Cadastre?

- Fully Digital Data Management
- Automated and Intelligent Processing
- Adopt Open Source Standard
- Expanded into 3D and 4D
- Data Analytics


### Key Components

- Smart Data Model
- Standard (LandXML)
- IT system CSMS



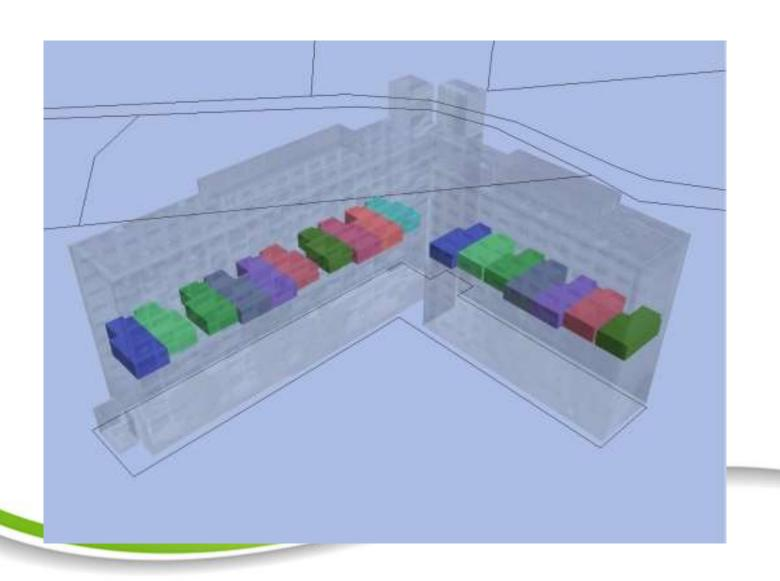


### 3D Cadastre – Subterranean



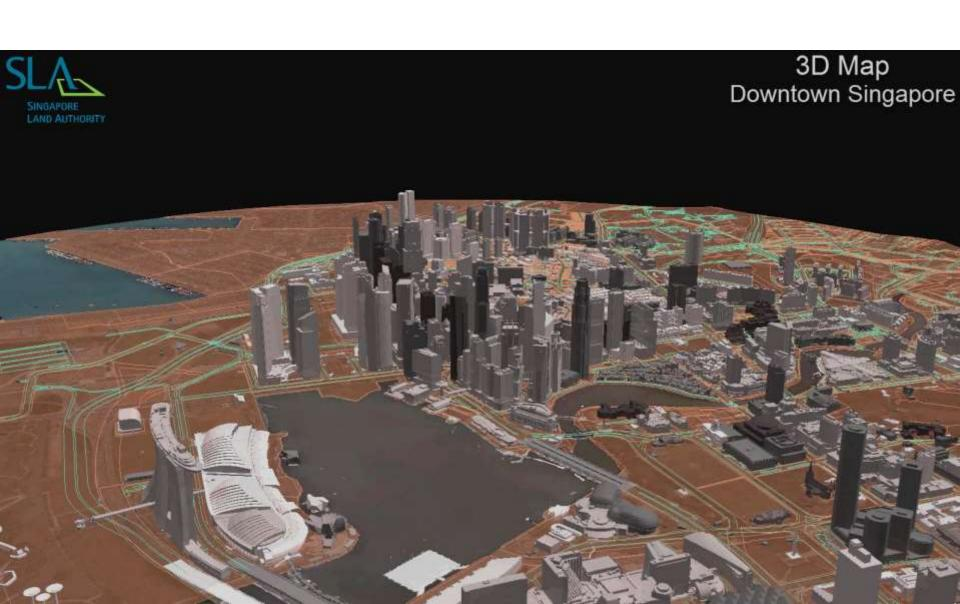


# 3D Cadastre – Building Subdivision





# 3D Mapping for City Models





### 3D National Mapping








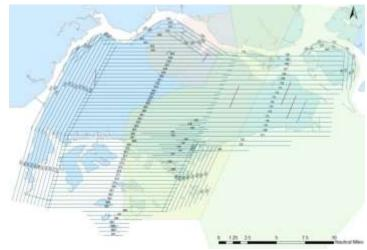
### Phase 1

# Airborne Laser Scanning and Imaging (completed: 2015)









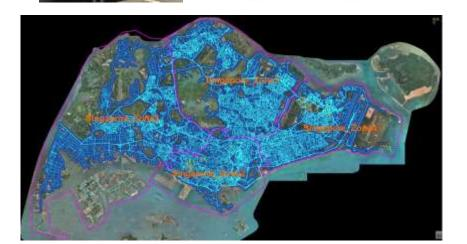
2014 Phase 1

2015

### Phase 2

# Mobile Laser Scanning and Imaging (completed: 2017)



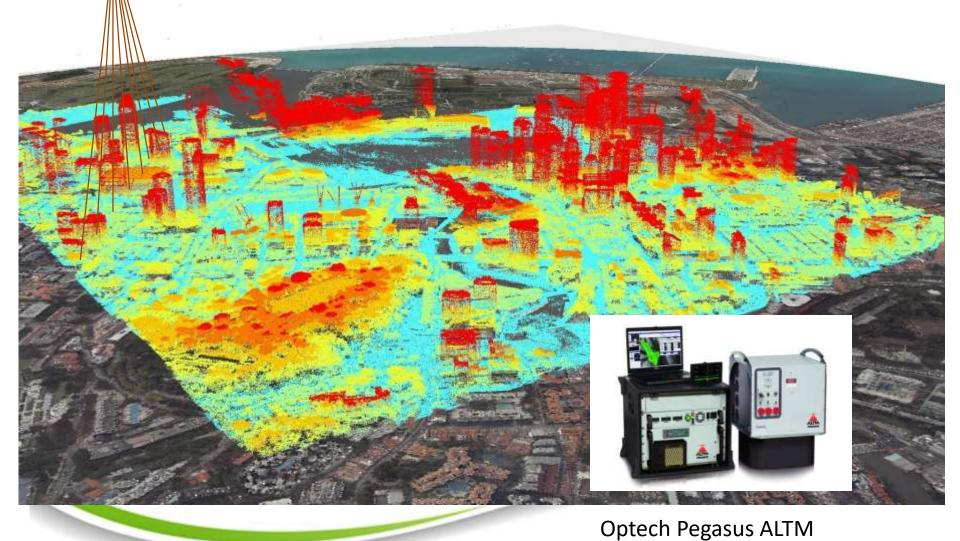


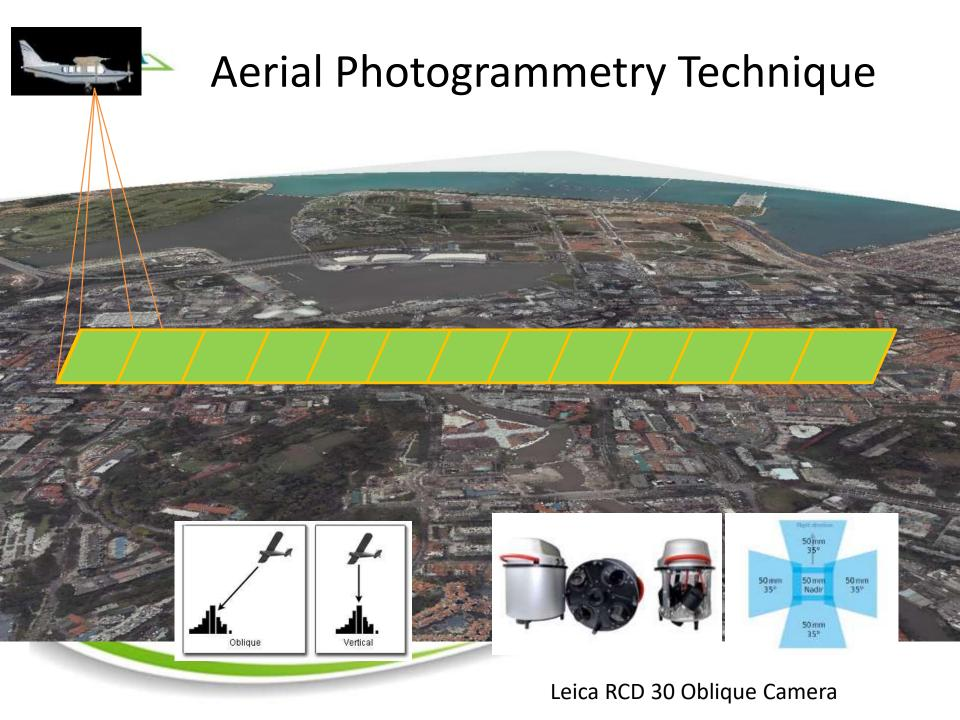
2016

2017

Phase 2

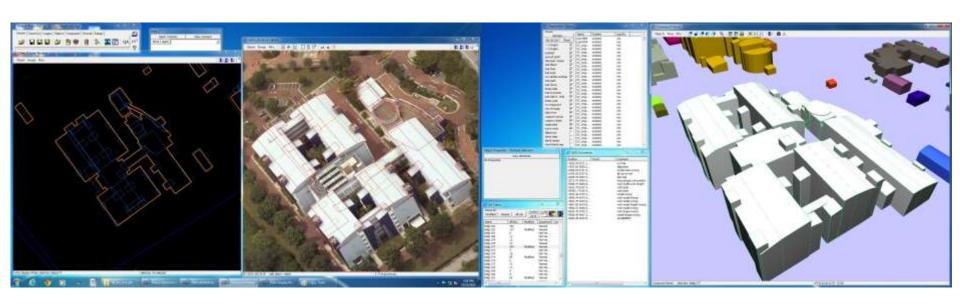
# Aerial Laser Scanning







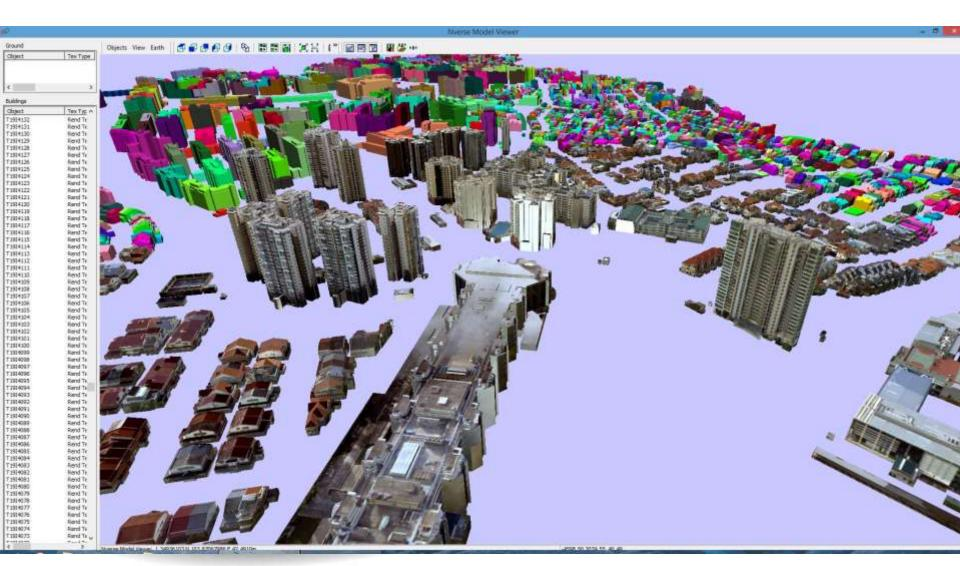
# **Building Modelling using Imagery**







## 3D Building Models





# 2D – 3D Photo-Realistic Map





# Aerial Vertical and Oblique Images





### Working with Partners and Agencies

### Partners

- PUB terrain model for flood management
- CAAS building height information for flight safety

### Internal SLA

- Identify Priority Area for Tree
   Maintenance in State Land
- Identify illegal dumping and unauthorised uses of state land

### Other Agencies

- Environmental
- Energy
- Transport







# Mobile Mapping System






Mobile Laser Scanner – Riegl VMX-450



360 Spherical Camera -Ladybug 5

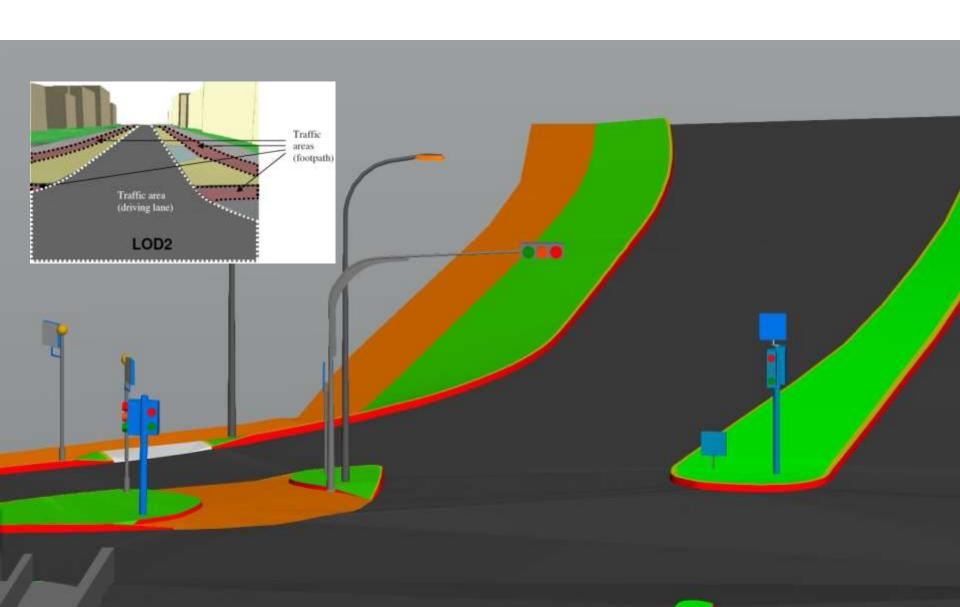









# 3D Modelling using Point Cloud data





### Benefits for Agencies

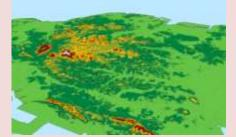








### 3D Products



**Digital Terrain Model & Digital Surface Model** 

**Photo Map** 

**3D Building Models and Building Height Information** 





**Road Surface and 3D Road Models** 

### **Applications**







#### **Underground Master Plan**



**National Geological Map** 



Slope Risk Analysis Map



#### **Coastal Protection Map**



**Planning** 



#### Virtual Singapore





#### Flight Safety Planning



#### **Urban Heat Island Study**









### **Driverless Vehicle Development**

**Tree Mapping** 













# Heritage Preservation using Terrestrial Laser Scanners











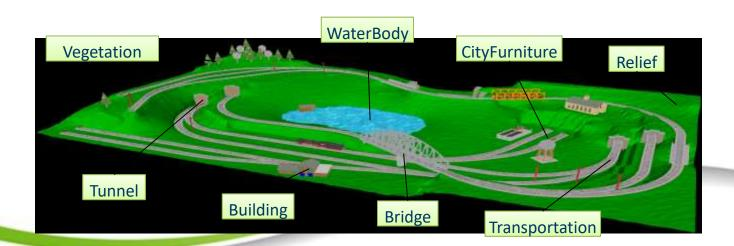
## Interoperability

OGC®
Open Geospatial Consortium, Inc.

- Adopt standards
- Sharing
  - capture once, use by many
  - Spatial data infrastructure









# Integrated Above and Underground 3D Map





### Singapore BIM Roadmap



BCA's BIM initiatives will make it easier for build environment businesses and professionals to harness the computer-aided building-modelling tool in their operations and work

Building Information Modelling (BIM) is an advanced computer technology that allows building performance to be simulated digitally so that design conflicts can be collectively resolved upfront to avoid costly abortive work at the construction stage.

It is widely accepted as an essential tool for built environment professionals to improve their productivity from the design to the downstream construction stages. The Roadmap comprises strategies and initiatives to facilitate businesses and professionals' transition from conventional 2D building plans to 3D models.

#### Expediting BIM Adoption Industry-Wide

BIM has been proven to save costs and time. It also improves the efficiency of manpower resources for businesses. However, BCA understands the challenges that businesses face in considering the use of a new technology in their



### BIM Models as a Source for City Model (3D GIS)





### 3D Convergence - Ubiquitous Cadastre



