

FIG WORKING WEEK 2021

Smart Surveyors for Land and Water Management KEYNOTE SESSION

Integrated Geospatial Information for Transformational Change

(Update on the Development of the IGIF and the Intended Way Forward)

Rosamond C. Bing Chief Executive Officer



Strengthening IGIF in developing countries can be achieved through the implementation of an integrated approach to geospatial information management

- PGSC Annual Meeting 2018
- UNGGIM Legal and Policy Framework / IGIF 2018
- PGSC launched its 10-year Strategic Plan (2017 2027)
- SAMOA Pathway
- Membership of UNGGIM



PGSC Annual Meeting 2018



4th Meeting of the Pacific Geospatial and Surveying Council






• UNGGIM Legal and Policy Framework / IGIF 2018





• PGSC launched its 10-year Strategic Plan (2017 – 2027)



Positioning Pacific Island Countries and Territories for the Future






SIDS ACCELERATED MODALITIES OF ACTION (S.A.M.O.A.) PATHWAY



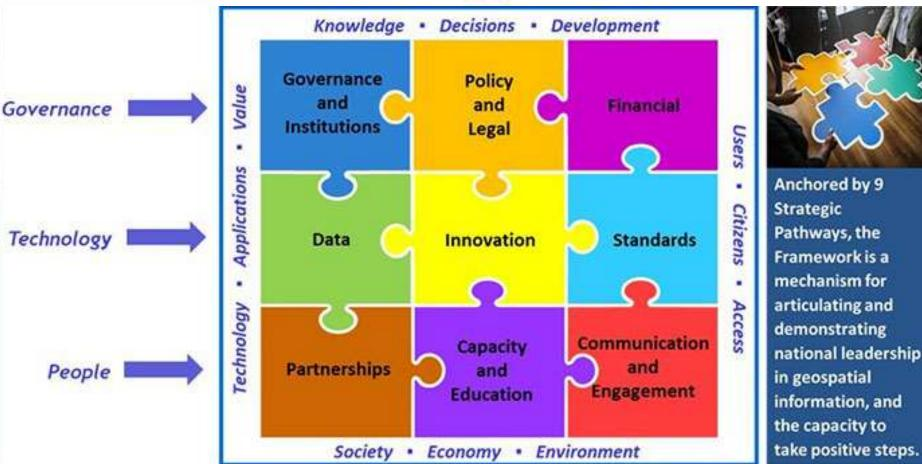
Membership of UNGGIM



UNITED NATIONS INITIATIVE ON GLOBAL GEOSPATIAL INFORMATION MANAGEMENT



100





Aligned to national strategies and arrangements – Tonga Strategic Development Framework II

 National Outcome A – More inclusive, sustainable and dynamic, knowledge-based economy

 National Outcome F – More inclusive, sustainable and effective land, resources and environment management and resilient to climate change and risk



Aligned to national strategies and arrangements – UNGGIM Engagement

- Legal and Policy Frameworks for GIM (Draft Annotated Geospatial Information Data Sharing Agreement and Form Geospatial Information Management Policy and Model GIM Legislation)
- Land Administration and Management (Framework for Effective Land Administration)
- Subcommittee of Geodesy (Concept Paper on Establishing a Global Geodetic Centre of Excellence) (Position Paper on Sustaining the Global Geodetic Reference Frame)

î 🎆

IGIF multi-dimensional and responding to clear policy needs

- Strengths of IGIF structured approach SDGS / IGIF 9 Pathways / Corporate Plan 10 Strategic Themes / Country Action Plan
- Ridge to Reef concept in project implementation
- WASH Water Resources Management Act 2020
- Multi-Hazard Early Warning Systems



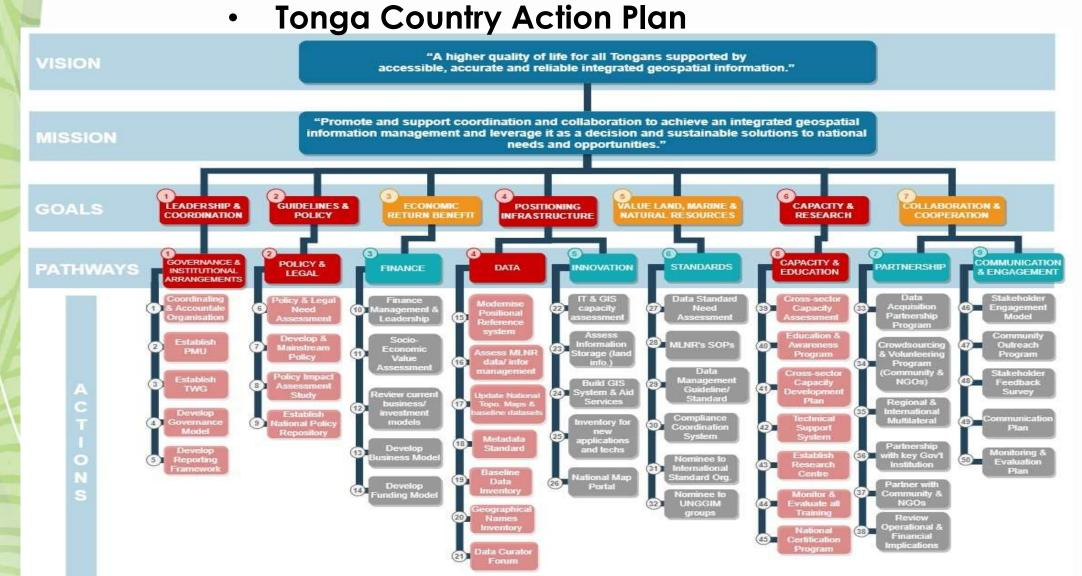
IGIF multi-dimensional and responding to clear policy needs

Corporate Plan – Strategic Theme





IGIF multi-dimensional and responding to clear policy needs





IGIF multi-dimensional and responding to clear policy needs – Regional

Pacific Geospatial and Surveying Council

Vision

Sustainable development in the Pacific Islands region enabled by world-class geospatial information and surveying services.

Mission

Pacific Island survey and geospatial services, including hazard mapping, urban planning, cadastre mapping, hydrography and other geospatial requirements for sustainable development, are sufficiently resourced to respond to member country priorities.

Goals

The PGSC enables regional leadership, direction and support for member states to engage stakeholders and the community on geospatial and surveying activities Countries across the region adopt a modern Geodetic Reference Frame (GRF) and technology underpinning geospatial systems and applications Geospatial and surveying activities at the national and regional level are supported by a diverse and sustainable resource base The geospatial and surveying community is self-reliant with a culture supportive of learning innovation and gender equity

١

Anchored into national development priorities – through the IGIF Tonga Country Action Plan Goals

- Capacity building and sustainability professional development and young professionals
 - Collaboration and stakeholder engagement inclusive
- Climate change adaptation and mitigation post cyclone recovery and reconstruction / water resources management



THANK YOU