Presented at the File e-Working Week 2021. Presented at the File e-Working the Netherlands SMART SURVEYORS FOR LAND AND WATER MANAGEMENT **CHALLENGES IN A NEW REALITY**



Capra Alessandro

10971

Underwater Photogrammetry for Change Detection

Tuesday, 22 June 15:00–16:30





F









UNDERWATER 3D MEASUREMENTS

- Resolution
- Accuracy
- Repeatability
- Spatial scale



Ecomar - Belize

PHOTOGRAMMETRY – GROUND REFERENCE NETWORK











UNDERWATER PHOTOGRAMMETRY – THE NETWORK

- Stable points materialization
- Distances measurements
- Height differences measurements (levelling)
- Least squares network adjustment

COORDINATES IN A LOCAL REFERENCE SYSTEM, FEW MM OF ACCURACY





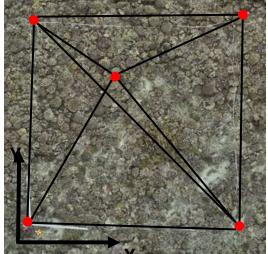















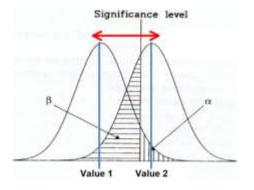


3D RESULTS AT DIFFERENT EPOCHS - MONITORING



Same reference system (accurate co-registration)

Known 3D models' errors



ARE THE DETECTED CHANGES SIGNIFICANT?










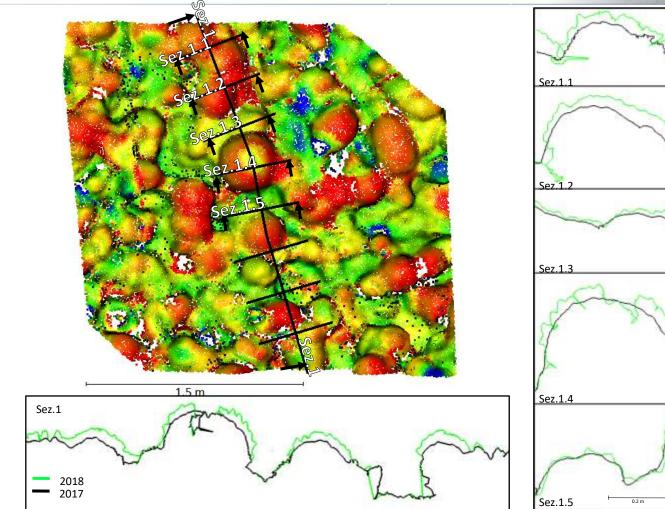
UNIVERSITY OF TWENTE.





high resolution high accuracy (mm | cm)

ORGANISED BY











GEOMETRY AND BIOMETRY

Systems for the monitoring and 3D reconstruction of marine bioconstructors organisms












PLATINUM SPONSORS













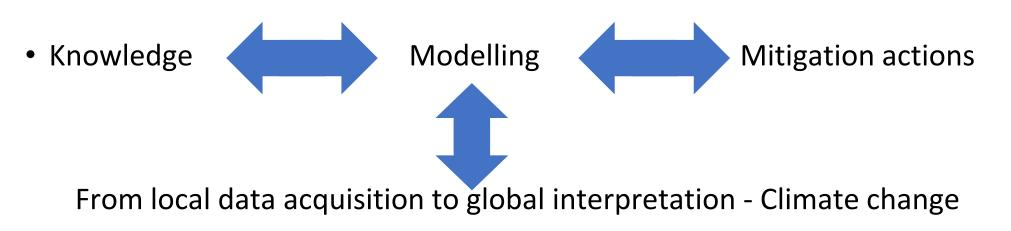
PLATINUM SPONSORS





CONCLUSIONS

- High resolution 3D survey and monitoring
- Biometry



(Global Reef Monitoring network - https://gcrmn.net/)





